

# 2011 Tōhoku earthquake and tsunami

On 11 March 2011, at 14:46 JST (05:46 UTC), a  $\underline{M}_w$  9.0-9.1 undersea megathrust earthquake occurred in the Pacific Ocean, 72 km (45 mi) east of the Oshika Peninsula of the Tōhoku region. It lasted approximately six minutes and caused a tsunami. It is sometimes known in Japan as the "Great East Japan Earthquake" (東日本大震災, Higashi nihon daishinsai), among other names. [en 1] The disaster is often referred to by its numerical date, 3.11 (read san ten ichi-ichi in Japanese). [31][32][33]

It was the most powerful earthquake ever recorded in Japan, and the fourth most powerful earthquake recorded in the world since modern seismography began in 1900. [34][35][36] The earthquake triggered powerful tsunami waves that may have reached heights of up to 40.5 meters (133 ft) in Miyako in Tōhoku's Iwate Prefecture, [37][38] and which, in the Sendai area, traveled at 700 km/h (435 mph)[39] and up to 10 km (6 mi) inland.[40] Residents of Sendai had only eight to ten minutes of warning, and more than a hundred evacuation sites were washed away.[39] The snowfall which accompanied the tsunami<sup>[41]</sup> and the freezing temperature hindered rescue works greatly; [42] for instance, Ishinomaki, the city with the most deaths, [43] was o °C (32 °F) as the tsunami hit. [44] The official figures released in 2021 reported 19,759 deaths, [45] 6,242 injured, [46] and 2,553 people missing, [47] and a report from 2015 indicated 228,863 people were still living away from their home in either temporary housing or due to permanent relocation. [48]

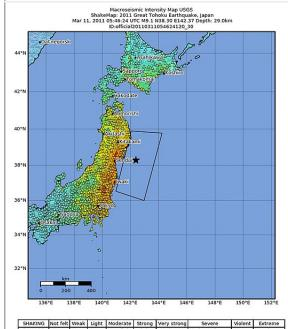
The tsunami caused the <u>Fukushima Daiichi nuclear disaster</u>, primarily the <u>meltdowns</u> of three of its reactors, the <u>discharge of radioactive water in Fukushima</u> and the associated evacuation zones affecting hundreds of thousands of residents. [49][50] Many electrical generators

# 2011 Tōhoku earthquake and tsunami

東北地方太平洋沖地震 東日本大震災



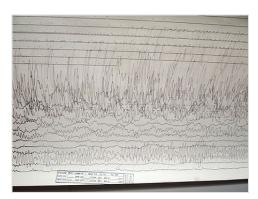
A helicopter flies over the port of <u>Sendai</u> to deliver food to survivors of the earthquake and tsunami.



ran out of fuel. The loss of electrical power halted cooling systems, causing heat to build up. The heat build-up caused the generation of hydrogen gas. Without ventilation, gas accumulated within the upper refueling hall and eventually exploded causing the refueling hall's blast panels to be forcefully ejected from the structure. Residents within a 20 km (12 mi) radius of the Fukushima Daiichi Nuclear Power Plant and a 10 km (6.2 mi) radius of the Fukushima Daini Nuclear Power Plant were evacuated.

Early estimates placed insured losses from the earthquake alone at US\$14.5 to \$34.6 billion. The Bank of Japan offered ¥15 trillion (US\$183 billion) to the banking system on 14 March 2011 in an effort to normalize market conditions. The estimated economic damages amounted to over \$300 billion, making it the costliest natural disaster in history. According to a 2020 study, "the earthquake and its aftermaths resulted in a 0.47 percentage point decline in Japan's real GDP growth in the year following the disaster."

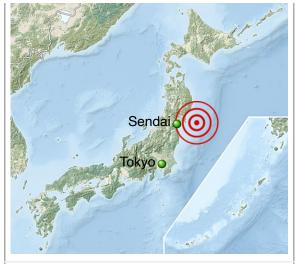
# Earthquake



A <u>seismogram</u> recorded in Massachusetts, United States

The magnitude 9.1  $(M_w)$ undersea megathrust earthquake occurred on 11 March 2011 at 14:46 JST (05:46 UTC) in the north-western Pacific Ocean at a relatively shallow depth of 32 km (20 mi), [9][56] with its epicenter

approximately 72 km (45 mi) east of the Oshika Peninsula of  $\overline{\text{Tohoku}}$ , Japan, lasting approximately six minutes. [9][10] The earthquake was initially reported as 7.9  $M_w$  by the



• W. 4. 14.		
UTC time	2011-03-11 05:46:24	
ISC event	16461282 (http://www.isc. ac.uk/cgi-bin/FormatBibpri nt.pl?evid=16461282)	
USGS- ANSS	ComCat (https://earthquak e.usgs.gov/earthquakes/e ventpage/official20110311 054624120_30)	
Local date	11 March 2011	
Local time	14:46:24 <u>JST</u>	
Duration	6 minutes	
Magnitude	9.0–9.1 M <sub>w</sub>	
Depth	29 km (18 mi)	
Epicenter	38.322°N 142.369°E	
Fault	Convergent boundary between Pacific Plate and Okhotsk microplate <sup>[1]</sup>	
Туре	Megathrust	
Areas affected	Japan (shaking, tsunami) Pacific Rim (tsunami)	
Total damage	\$360 billion <u>USD</u>	
Max. intensity	<u>JMA 7</u> ( <u>MMI XI</u> ) [2][3]	
Peak	2.99 <u>g</u> [4]	

<u>USGS</u> before it was quickly upgraded to 8.8  $M_w$ , then to 8.9  $M_w$ , [57] and then finally to 9.0  $M_w$ . [58][59] On 11 July 2016, the USGS further upgraded the earthquake to 9.1. Sendai was the nearest major city to the earthquake, 130 km (81 mi) from the epicenter; the earthquake occurred 373 km (232 mi) northeast of Tokyo. [9] A 2018 study placed the magnitude at 8.7, [60] while a 2019 study put it at 9.2. [61]

The main earthquake was preceded by a number of large foreshocks, with hundreds of aftershocks reported. One of the first major foreshocks was a 7.2  $M_w$  event on 9 March, approximately 40 km (25 mi) from the epicenter of the 11 March earthquake, with another three on the same day in excess of 6.0  $M_w$ . Following the main earthquake on 11 March, a 7.4  $M_w$  aftershock was reported at 15:08 JST (6:06 UTC), succeeded by a 7.9  $M_w$  at 15:15 JST (6:16 UTC) and a 7.7  $M_w$  at 15:26 JST (6:26 UTC). Over 800

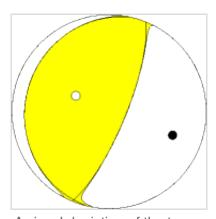
acceleration				
Peak velocity	117.41 <u>cm/s</u>			
Tsunami	Up to 40.5 m (133 ft) in Miyako, Iwate, Tōhoku			
Landslides	Yes			
Foreshocks	List of foreshocks and aftershocks of the 2011  Tōhoku earthquake			
Aftershocks	13,386 (as of 6 March 2018) <sup>[5]</sup>			
Casualties	19,759 deaths, <sup>[6]</sup> 6,242 injured, <sup>[7]</sup> 2,553 people missing <sup>[8]</sup>			
Citations	[9][10][11][12][13][14]			

aftershocks of magnitude 4.5  $M_w$  or greater have occurred since the initial quake, [64] including one on 26 October 2013 (local time) of magnitude 7.1  $M_w$ . Aftershocks follow Omori's law, which states that the rate of aftershocks declines with the reciprocal of the time since the main quake. The aftershocks will thus taper off in time, but could continue for years. [66]

The earthquake moved <u>Honshu</u> 2.4 m (8 ft) east, shifted the Earth on its axis by estimates of between 10 and 25 cm (4 and 10 in), [67][68] [69] increased Earth's rotational speed by 1.8 µs per day, [70] and generated <u>infrasound</u> waves detected in perturbations of the low-orbiting Gravity Field and Steady-State Ocean Circulation Explorer satellite. [71] Initially, the earthquake caused sinking of part of Honshu's Pacific coast by up to roughly a metre, but after about three years, the coast rose back and then kept on rising to exceed its original height. [72][73][74][75]

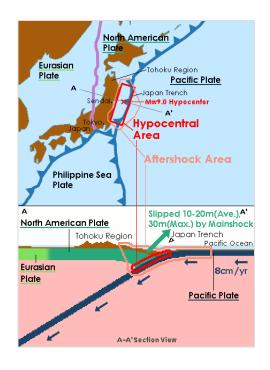
### Geology

This megathrust earthquake was a recurrence of the mechanism of the earlier 869 Sanriku earthquake, which has been estimated as having a magnitude of at least 8.4  $M_w$ , which also created a large



A visual depiction of the type of faulting that caused the main tremor, low-angle thrusting on a west-dipping fault plane

tsunami that inundated the Sendai plain. [39][76][77] Three tsunami deposits have been identified within the Holocene sequence of the plain, all formed within the last 3,000 years, suggesting an



Mechanism of 2011 Tōhoku earthquake

800 to 1,100 year recurrence interval for large tsunamigenic earthquakes. In 2001 it was reckoned that there was a high likelihood of a large tsunami hitting the Sendai plain as more than 1,100 years had then elapsed. [78] In 2007, the probability of an earthquake with a magnitude of  $M_{\rm w}$  8.1–8.3 was estimated as 99% within the following 30 years. [79]

This earthquake occurred where the Pacific Plate is subducting under the plate beneath northern Honshu. [68][80] The Pacific Plate, which moves at a rate of 8 to 9 cm (3.1 to 3.5 in) per year, dips under Honshu's underlying plate, building large amounts of elastic energy. This motion pushes the upper plate down until the accumulated stress causes a seismic slip-rupture event. The break caused the sea floor to rise by several metres. [80] The magnitude of this earthquake was a surprise to some seismologists.[81] A quake of this magnitude usually has a rupture length of at least 500 km (310 mi) and generally requires a long, relatively straight fault surface. Because the plate boundary and subduction zone in the area of the Honshu rupture is not very straight, it is unusual for the magnitude of its earthquake to exceed 8.5  $M_{\rm w}$ . [81] The hypocentral region of this earthquake extended from offshore Iwate Prefecture to offshore Ibaraki Prefecture. [82] The Japanese Meteorological Agency said that the earthquake may have ruptured the fault

zone from Iwate to Ibaraki with a length of 500 km (310 mi) and a width of 200 km (120 mi). [83] Analysis showed that this earthquake consisted of a set of three events. [85] Other major earthquakes with tsunamis struck the Sanriku Coast region in 1896 and in 1933.

The source area of this earthquake has a relatively high coupling coefficient surrounded by areas of relatively low coupling coefficients in the west, north, and south. From the averaged coupling coefficient of 0.5–0.8 in the source area and the seismic moment, it was estimated that the slip deficit of this earthquake was accumulated over a period of 260–880 years, which is consistent with the recurrence interval of such great earthquakes estimated from the tsunami deposit data. The seismic moment of this earthquake accounts for about 93% of the estimated cumulative moment from 1926 to March 2011. Hence, earthquakes in this area with magnitudes of about 7 since 1926 had only released part of the accumulated energy. In the area near the trench, the coupling coefficient is high, which could act as the source of the large tsunami. [86]

Most of the foreshocks are interplate earthquakes with thrust-type focal mechanisms. Both interplate and intraplate earthquakes appeared in the aftershocks offshore Sanriku coast with considerable proportions. [87]

#### **Energy**

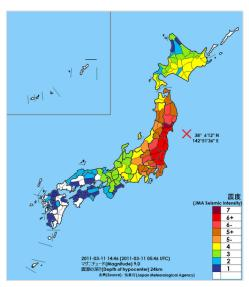
The <u>surface energy</u> of the seismic waves from the earthquake was calculated to be  $1.9 \times 10^{17}$  joules, which is nearly double that of the 9.1 M<sub>w</sub> <u>2004 Indian Ocean earthquake and tsunami</u> that killed 230,000 people. If harnessed, the seismic energy from this earthquake would power a city the size of Los Angeles for an entire year. The <u>seismic moment</u> (M<sub>0</sub>), which represents a physical size for the event, was calculated by the USGS at  $3.9 \times 10^{22}$  joules, slightly less than the 2004 Indian Ocean quake.

Japan's National Research Institute for Earth Science and Disaster Prevention (NIED) calculated a peak ground acceleration of 2.99 g (29.33 m/s²). The largest individual recording in Japan was 2.7 g, in Miyagi Prefecture, 75 km from the epicentre; the highest reading in the Tokyo metropolitan area was 0.16 g. g.

#### **Intensity**

The strong ground motion registered at the maximum of 7 on the Japan Meteorological Agency seismic intensity scale in Kurihara, Miyagi Prefecture. [94] Three other prefectures—Fukushima, Ibaraki and Tochigi—recorded a 6 upper on the JMA scale. Seismic stations in Iwate, Gunma, Saitama and Chiba Prefecture measured a 6 lower, recording a 5 upper in Tokyo.

Intensity	Prefecture <sup>[95]</sup>		
JMA 7	Miyagi		
JMA 6+	Fukushima, Ibaraki, Tochigi		
JMA 6-	Iwate, Gunma, Saitama, Chiba		
JMA 5+	Aomori, Akita, Yamagata, Tokyo, Kanagawa, Yamanashi		
JMA 5-	Niigata, Nagano, Shizuoka		
JMA 4	Hokkaido, Gifu, Aichi		
JMA 3	Toyama, Ishikawa, Fukui, Mie, Shiga, Kyoto, Osaka, Hyogo, Nara		
JMA 2	Wakayama, Tottori, Shimane, Okayama, Tokushima, Kochi, Saga, Kumamoto		
JMA 1	Hiroshima, Kagawa, Ehime, Yamaguchi, Fukuoka, Nagasaki, Oita, Kagoshima		



<u>Seismic intensity</u> observations resulting from mainshock

Intensity	Prefecture	Location <sup>[95]</sup>	
JMA 7	Miyagi	Kurihara	
JMA 6+	Miyagi	Wakuya, Tome, Misato, Osaki, Natori, Zao, Kawasaki, Yamamoto, Sendai (Miyagino), Ishinomaki, Shiogama, Higashimatsushima, Ohira	
	Fukushima	Shirakawa, Sukagawa, Kunimi, Kagamiishi, Ten-ei, Naraha, Tomioka, Okuma, Futaba, Namie, Shinchi	
	Ibaraki	Hokota, Hitachi, Takahagi, Omitama, Naka, Kasama, Chikusei, Hitachiomiya	
	Tochigi	Otawara, Utsunomiya, Mooka, Ichikai, Takanezawa	
<u>JMA 6–</u>	lwate	Ofunato, Rikuzentakata, Kamaishi, Takizawa, Yahaba, Hanamaki, Ichinoseki, Ōshū	
	Miyagi	Kesennuma, Minamisanriku, Shiroishi, Kakuda, Iwanuma, Ogawara, Watari, Sendai (Aoba, Wakabayashi, Izumi), Matsushima, Rifu, Taiwa, Ōsato, Tomiya	
	Fukushima	Fukushima, Koriyama, Nihonmatsu, Koori, Kawamata, Nishigō, Nakajima, Yabuki, Tanagura, Tamakawa, Asakawa, Ono, Tamura, Date, Motomiya, Iwaki, Soma, Hirono, Kawauchi, Iitate, Minamisoma	
	Ibaraki	Mito, Kitaibaraki, Hitachinaka, Ibaraki, Tokai, Hitachiota, Tsuchiura, Ishioka, Toride, Tsukuba, Kashima, Itako, Miho, Bando, Inashiki, Kasumigaura, Namegata, Sakuragawa, Joso, Tsukubamirai, Shirosato	
	Tochigi	Nasu, Nasushiobara, Haga, Nasukarasuyama, Nakagawa	
	Gunma	Kiryu	
	Saitama	Miyashiro	
	Chiba	Narita, Inzai	

### **Geophysical effects**

Portions of northeastern Japan shifted by as much as 2.4 metres (7 ft 10 in) closer to North America, [67][68] making some sections of Japan's landmass wider than before. [68] Those areas of Japan closest to the epicenter experienced the largest shifts. [68] A 400-kilometre (250 mi) stretch of coastline dropped vertically by 0.6 metres (2 ft 0 in), allowing the tsunami to travel farther and faster onto land. [68] One early estimate suggested that the Pacific plate may have moved westward by up to 20 metres (66 ft), [96] and another early estimate put the amount of slippage at as much as 40 m (130 ft). [97] On 6 April the Japanese coast guard said that the quake shifted the seabed near the epicenter 24 metres (79 ft) and elevated the seabed off the coast of Miyagi Prefecture by 3 metres (9.8 ft). [98] A report by the Japan Agency for Marine-Earth Science and Technology, published in Science on 2 December 2011, concluded that the seabed in the area between the



epicenter and the <u>Japan Trench</u> moved 50 metres (160 ft) east-southeast and rose about 7 metres (23 ft) as a result of the quake. The report also stated that the quake had caused several major landslides on the seabed in the affected area. [99]

The Earth's axis shifted by estimates of between 10 and 25 cm (4 and 10 in). [67][68][69] This deviation led to a number of small planetary changes, including the length of a day, the tilt of the Earth, and the Chandler wobble. [69] The speed of the Earth's rotation increased, shortening the day by 1.8 microseconds due to the redistribution of Earth's mass. [100] The axial shift was caused by the redistribution of mass on the Earth's surface, which changed the planet's moment of inertia. Because of conservation of angular momentum, such changes of inertia result in small changes to the Earth's rate of rotation. [101] These are expected changes [69] for an earthquake of this magnitude. [67][100] The earthquake also generated infrasound waves detected by perturbations in the orbit of the GOCE satellite, which thus serendipitously became the first seismograph in orbit. [71]

Following the earthquake, cracks were observed to have formed in the roof of Mount Fuji's magma chamber.  $^{[102]}$ 

<u>Seiches</u> observed in <u>Sognefjorden</u>, Norway were attributed to distant <u>S waves</u> and <u>Love waves</u> generated by the earthquake. These seiches began to occur roughly half an hour after the main shock hit Japan, and continued to occur for 3 hours, during which waves of up to 1.5 meters high were observed. [103]

Hypocentral region boundaries (source: the Japanese

Headquarters for Earthquake
Research Promotion)

Soil liquefaction was evident in areas of reclaimed land around Tokyo, particularly in <u>Urayasu</u>, <u>[104][105]</u> <u>Chiba City</u>, <u>Funabashi</u>, <u>Narashino</u> (all in <u>Chiba Prefecture</u>) and in the <u>Koto</u>, <u>Edogawa</u>, <u>Minato</u>, <u>Chūō</u>, and <u>Ōta</u> Wards of Tokyo. Approximately 30 homes or buildings were destroyed and 1,046 other buildings were damaged to varying degrees. <u>[106]</u> Nearby <u>Haneda Airport</u>, built mostly on reclaimed land, was not damaged. <u>Odaiba</u> also experienced liquefaction, but damage was minimal. <u>[107]</u>

<u>Shinmoedake</u>, a volcano in <u>Kyushu</u>, erupted three days after the earthquake. The volcano had previously erupted in January 2011; it is not known if the later eruption was linked to the earthquake. <u>[108]</u> In <u>Antarctica</u>, the seismic waves from the earthquake were reported to have caused the <u>Whillans Ice Stream</u> to slip by about 0.5 metres (1 ft 8 in). <u>[109]</u>

The first sign international researchers had that the earthquake caused such a dramatic change in the Earth's rotation came from the United States Geological Survey which monitors Global Positioning Satellite (GPS) stations across the world. The Survey team had several GPS monitors located near the scene of the earthquake. The GPS station located nearest the epicenter moved almost 4 m (13 ft). This motivated government researchers to look into other ways the earthquake may have had large scale effects on the planet. Calculations at NASA's Jet Propulsion Laboratory determined that the Earth's rotation was changed by the earthquake to the point where the days are now 1.8 microseconds shorter. [110]



Soil liquefaction in Kōtō, Tokyo

#### **Aftershocks**



Tōhoku earthquake and aftershocks from 11 to 14 March

Japan experienced over 1,000 aftershocks since the earthquake, with 80 registering over magnitude 6.0  $M_w$  and several of which have been over magnitude 7.0  $M_w$ .

A magnitude 7.4  $M_w$  at 15:08 (JST), 7.9  $M_w$  at 15:15 and a 7.7  $M_w$  quake at 15:26 all occurred on 11 March. [111]

A month later, a <u>major aftershock</u> struck offshore on 7 April with a magnitude of 7.1  $M_w$ . Its epicenter was underwater, 66 km (41 mi) off the coast of Sendai. The <u>Japan Meteorological Agency</u> assigned a magnitude of 7.4  $M_{JMA}$ , while the <u>U.S. Geological Survey</u> lowered it to 7.1  $M_w$ . [112] At least four people were killed, and electricity was cut off across

Four days later on 11 April, another magnitude 7.1  $M_W$  aftershock struck Fukushima, causing additional damage and killing a total of three people. [116][117]

On 7 December 2012 a large aftershock of magnitude 7.3  $M_W$  caused a minor tsunami, and again on 26 October 2013 a small tsunami was recorded after a 7.1  $M_W$  aftershock. [118]

As of 16 March 2012 aftershocks continued, totaling 1887 events over magnitude 4.0; a regularly updated map showing all shocks of magnitude 4.5 and above near or off the east coast of Honshu in the last seven days [119] showed over 20 events. [120]

As of 11 March 2016 there had been 869 aftershocks of 5.0  $M_w$  or greater, 118 of 6.0  $M_w$  or greater, and 9 over 7.0  $M_w$  as reported by the Japanese Meteorological Agency. [121]

The number of aftershocks was associated with decreased health across Japan. [122]

On 13 February 2021, a <u>magnitude 7.1–7.3</u> earthquake struck off the coast of Sendai. It caused some damage in Miyagi and Fukushima prefectures. One person was killed, and 185 were injured. [123][124]

#### Land subsidence

The Geospatial Information Authority of Japan reported land subsidence based on the height of <u>triangulation stations</u> in the area measured by <u>GPS</u> as compared to their previous values from 14 April 2011. [125]

- Miyako, Iwate 0.50 metres (1 ft 8 in)
- Yamada, Iwate 0.53 metres (1 ft 9 in)
- Ōtsuchi, Iwate 0.35 metres (1 ft 2 in)<sup>[126]</sup>
- Kamaishi, Iwate 0.66 metres (2 ft 2 in)
- Ōfunato, Iwate 0.73 metres (2 ft 5 in)
- Rikuzentakata, Iwate 0.84 metres (2 ft 9 in)
- Kesennuma, Miyagi 0.74 metres (2 ft 5 in)
- Minamisanriku, Miyagi 0.69 metres (2 ft 3 in)
- Oshika Peninsula, Miyagi 1.2 metres (3 ft 11 in)<sup>[126]</sup>
- Ishinomaki, Miyagi 0.78 metres (2 ft 7 in)
- Higashimatsushima, Miyagi 0.43 metres (1 ft 5 in)
- Iwanuma, Miyagi 0.47 metres (1 ft 7 in)
- Sōma, Fukushima 0.29 metres (11 in)

Scientists say that the subsidence is permanent. As a result, the communities in question are now more susceptible to flooding during high tides. [127]

### **Earthquake Warning System**

One minute before the earthquake was felt in Tokyo, the Earthquake Early Warning system, which includes more than 1,000 seismometers in Japan, sent out warnings of impending



Satellite image shows snowfall on agricultural fields in Sendai area. See § Weather conditions

paragraph for details.



Land subsidence and soil liquefaction at Shin-Urayasu Station in Urayasu, Chiba, near Tokyo

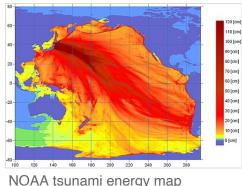
strong shaking to millions. It is believed that the early warning

by the Japan Meteorological Agency (JMA) saved many lives. [128][129] The warning for the general public was delivered about eight seconds after the first P wave was detected, or about 31 seconds after the earthquake occurred. However, the estimated intensities were smaller than the actual ones in some places, especially in Kanto, Koshinetsu, and Northern Tōhoku regions where the populace warning did not trigger. According to the Japan Meteorological Agency, reasons for the underestimation include a saturated magnitude scale when using maximum amplitude as input, failure to fully take into account the area of the hypocenter, and the initial amplitude of the earthquake being less than that which would be predicted by an empirical relationship. [130][131][132]

There were also cases where large differences between estimated intensities by the Earthquake Early Warning system and the actual intensities occurred in the aftershocks and triggered earthquakes. Such discrepancies in the warning were attributed by the JMA to the system's inability to distinguish between two different earthquakes that happened at around same time, as well as to the reduced number of reporting seismometers due to power outages and connection failures. [134] The system's software was subsequently modified to handle this kind of situation. [135]

# **Tsunami**

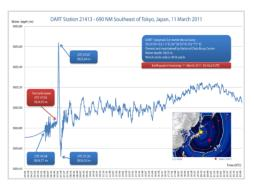
An upthrust of 6 to 8 metres (20 to 26 ft) along a 180 kilometres (110 mi) wide seabed at 60 kilometres (37 mi) offshore from the east coast of Tōhoku<sup>[136]</sup> resulted in a major tsunami that brought destruction along the Pacific coastline of Japan's northern islands. Thousands of people died and entire towns were devastated. The tsunami propagated throughout the Pacific Ocean region reaching the entire Pacific coast of North and South America from Alaska to Chile. Warnings were issued and evacuations were carried out in many countries bordering the Pacific. Although the tsunami affected many of these places, the heights of the waves were minor. [137][138][139]



Chile's Pacific coast, one of the farthest from Japan at about 17,000 kilometres (11,000 mi) away, was struck by waves 2 metres (6.6 ft) high, [140][141][142] compared with an estimated wave height of 38.9 metres (128 ft) at Omoe peninsula, Miyako city, Japan. [38]

# **Japan**

The <u>tsunami warning</u> issued by the <u>Japan Meteorological Agency</u> was the most serious on its warning scale; it was rated as a "major tsunami", being at least 3 metres (9.8 ft) high. [143] The actual height prediction varied, the greatest being for Miyagi at 6 metres (20 ft) high. [144] The tsunami inundated a total area of approximately 561 square kilometres (217 sq mi) in Japan. [145]



Water column height on 11 March 2011 at <u>DART</u> Station, 690 NM southeast of Tokyo

The earthquake took place at 14:46 JST (UTC 05:46) around 67 kilometres (42 mi) from the nearest point on Japan's coastline, and initial estimates indicated the tsunami would have taken 10 to 30 minutes to reach the areas first affected, and then areas farther north and south based on the geography of the coastline. [146][147] At 15:55 JST, a tsunami was observed flooding Sendai Airport, which is located near the coast of Miyagi Prefecture, [148][149] with waves sweeping away cars and planes and flooding various buildings as they traveled inland. [150][151] The impact of the tsunami in and around Sendai Airport was filmed by an NHK News helicopter, showing a number of vehicles on local roads trying to escape the

approaching wave and being engulfed by it. [152] A 4-metre-high (13 ft) tsunami hit <u>Iwate</u> <u>Prefecture</u>. Wakabayashi Ward in Sendai was also particularly hard hit. [153] At least 101 designated tsunami evacuation sites were hit by the wave. [39][154]

Like the 2004 Indian Ocean earthquake and tsunami, the damage by surging water, though much more localized, was far more deadly and destructive than the actual quake. Entire towns were destroyed in tsunami-hit areas in Japan, including 9,500 missing in Minamisanriku; one thousand bodies had been recovered in the town by 14 March 2011. [156]

Among the factors in the high death toll was the unexpectedly large water surge. The <u>sea walls</u> in several cities had been built to protect against tsunamis of much lower heights. Also, many people caught in the tsunami thought they were on high enough ground to be safe. [158] According to a special committee on disaster prevention designated by the Japanese government, the tsunami protection policy had been intended to deal with only tsunamis that had been scientifically proved to occur



The city of <u>Rikuzentakata</u>, <u>Iwate</u> <u>Prefecture</u>, suffered extensive damage from the tsunami, with almost the entirety of the lower area of the city being destroyed.

repeatedly. The committee advised that future policy should be to protect against the highest possible tsunami. Because tsunami walls had been <u>overtopped</u>, the committee also suggested, besides building taller tsunami walls, also teaching citizens how to evacuate if a large-scale tsunami should strike. [159][160]



Tsunami flooding on the <u>Sendai</u> Airport runway

Large parts of Kuji and the southern section of Ōfunato including the port area were almost entirely destroyed. [161][162] Also largely destroyed was Rikuzentakata, where the tsunami was three stories high. [163][164] Other cities destroyed or heavily damaged by the tsunami



include <u>Kamaishi</u>, <u>Miyako</u>, <u>Ōtsuchi</u>, and <u>Yamada</u> (in Iwate Prefecture), <u>Namie</u>, <u>Sōma</u>, and <u>Minamisōma</u> (in Fukushima Prefecture) and <u>Shichigahama</u>, <u>Higashimatsushima</u>, <u>Onagawa</u>, <u>Natori</u>, <u>Ishinomaki</u>, and <u>Kesennuma</u> (in Miyagi Prefecture). [165][166][167][168][169][170][171] The most severe effects of the tsunami were felt along a 670-kilometre-long (420 mi) stretch of coastline from <u>Erimo</u>, <u>Hokkaido</u>, in the north to <u>Ōarai</u>, <u>Ibaraki</u>, in the south, with most of the destruction in that area occurring in the hour following the earthquake. [172] Near <u>Ōarai</u>, people captured images of a huge <u>whirlpool</u> that had been generated by the tsunami. [173] The tsunami washed away the sole bridge to Miyatojima, Miyagi, isolating the island's 900

While the tsunami was able to surmount <u>sea walls</u> and <u>floodgates</u> in many areas along the coastline of the Tohoku region, <u>Fudai</u>, <u>Iwate</u>, was spared destruction due to its 15.5-metre (51 ft) floodgate, which successfully withstood the waves. [157]

residents. A 2 metres (6 ft 7 in) high tsunami hit Chiba Prefecture about 2½ hours after the quake, causing heavy damage to cities such as Asahi.

On 13 March 2011, the <u>Japan Meteorological Agency</u> (JMA) published details of tsunami observations recorded around the coastline of Japan following the earthquake. These observations included tsunami maximum readings of over 3 metres (9.8 ft) at the following locations and times on 11 March 2011, following the earthquake at 14:46 JST: [176]

- 15:12 JST off Kamaishi 6.8 metres (22 ft)
- 15:15 JST Ōfunato 3.2 metres (10 ft) or higher
- 15:20 JST Ishinomaki-shi Ayukawa 3.3 metres (11 ft) or higher
- 15:21 JST Miyako 4 metres (13 ft) or higher
- 15:21 JST <u>Kamaishi</u> 4.1 metres (13 ft) or higher
- 15:44 JST Erimo-cho Shoya 3.5 metres (11 ft)
- 15:50 JST Sōma 7.3 metres (24 ft) or higher
- 16:52 JST <u>Ōarai</u> 4.2 metres (14 ft)

Many areas were also affected by waves of 1 to 3 metres (3 ft 3 in to 9 ft 10 in) in height, and the JMA bulletin also included the caveat that "At some parts of the coasts, tsunamis may be higher than those observed at the observation sites." The timing of the earliest recorded tsunami maximum readings ranged from 15:12 to 15:21, between 26 and 35 minutes after the earthquake had struck. The bulletin also included initial tsunami observation details, as well as more detailed maps for the coastlines affected by the tsunami waves. [177][178]

JMA also reported offshore tsunami height recorded by  $\underline{\text{telemetry from } \underline{\text{moored}}}$   $\underline{\text{GPS}}$  wave-height meter buoys as  $\underline{\text{follows:}}^{\underline{[179]}}$ 



Peak tsunami wave height summits, color-coded with red representing most severe

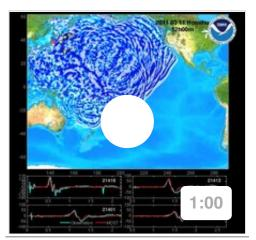
- offshore of central lwate (Miyako) 6.3 metres (21 ft)
- offshore of northern Iwate (Kuji) 6 metres (20 ft)
- offshore of northern Miyagi (Kesennuma) 6 metres (20 ft)

On 25 March 2011, Port and Airport Research Institute (PARI) reported tsunami height by visiting the port sites as follows: [180]

- Port of Hachinohe 5–6 metres (16–20 ft)
- Port of Hachinohe area 8–9 metres (26–30 ft)
- Port of Kuji 8–9 metres (26–30 ft)
- Port of Kamaishi 7–9 metres (23–30 ft)
- Port of Ōfunato 9.5 metres (31 ft)
- Run up height, port of Ōfunato area 24 metres (79 ft)
- Fishery port of Onagawa 15 metres (49 ft)
- Port of <u>Ishinomaki</u> 5 metres (16 ft)
- Shiogama section of Shiogama-Sendai port 4 metres (13 ft)
- Sendai section of Shiogama-Sendai port 8 metres (26 ft)
- Sendai Airport area 12 metres (39 ft)

The tsunami at Ryōri Bay (綾里湾), Ōfunato reached a height of 40.1 metres (132 ft) (run-up elevation). Fishing equipment was scattered on the high cliff above the bay. [181][182] At Tarō, Iwate, the tsunami reached a height of 37.9 metres (124 ft) up the slope of a mountain some 200 metres (660 ft) away from the coastline. [183] Also, at the slope of a nearby mountain from 400 metres (1,300 ft) away at Aneyoshi fishery port (姉吉漁港) of Omoe peninsula (重茂半島) in Miyako, Iwate, Tokyo University of Marine Science and Technology found estimated tsunami run up height of 38.9 metres (128 ft). [38] This height is deemed the record in Japan historically, as of reporting

date, that exceeds 38.2 metres (125 ft) from the 1896 Meiji-Sanriku earthquake. It was also estimated that the tsunami reached heights of up to 40.5 metres (133 ft) in Miyako in Tōhoku's Iwate Prefecture. The inundated areas closely matched those of the 869 Sanriku tsunami.



NOAA animation of the tsunami's propagation



Tsunami in Miyako, Iwate

Inundation heights were observed along 2,000 kilometres (1,200 mi) of the coast from Hokkaido to Kyushu in a 2012 study. Maximum run-up heights greater than 10 metres (33 ft) were distributed along 530 kilometres (330 mi) of coast, and maximum run-up heights greater than 20 metres (66 ft) were distributed along 200 kilometres (120 mi) of the coast, measured directly. [186] The tsunami resulted in significant erosion of the Rikuzen-Takata coastline, mainly caused by backwash. A 2016 study indicated that the coast has not naturally recovered at a desirable rate since the tsunami. [187]

A Japanese government study found that 58% of people in coastal areas in Iwate, Miyagi, and Fukushima prefectures heeded tsunami warnings immediately after the quake and headed for higher ground. Of those who attempted to evacuate after hearing the warning, only five percent were caught in the tsunami. Of those who did not heed the warning, 49% were hit by the water. [188]

Delayed evacuations in response to the warnings had a number of causes. The tsunami height that had been initially predicted by the tsunami warning system was lower than the actual tsunami height; this error contributed to the delayed escape of some residents. The discrepancy arose as follows: in order to

produce a quick prediction of a tsunami's height and thus to provide a timely warning, the initial earthquake and tsunami warning that was issued for the event was based on a calculation that requires only about three minutes. This calculation is, in turn, based on the maximum amplitude of the seismic wave. The amplitude of the seismic wave is measured using the JMA magnitude scale, which is similar to Richter magnitude scale. However, these scales "saturate" for earthquakes that are above a certain magnitude (magnitude 8 on the JMA scale); that is, in the case of very large earthquakes, the scales' values change little despite large differences in the earthquakes' energy. This resulted in an underestimation of the tsunami's height in initial reports. Problems in issuing updates also contributed to delays in evacuations. The warning system was supposed to be updated about 15 minutes after the earthquake occurred, by which time the calculation for the moment magnitude scale would normally be completed. However, the strong quake had exceeded the measurement limit of all of the teleseismometers within Japan, and thus it was impossible to calculate the moment magnitude based on data from those seismometers. Another cause of

delayed evacuations was the release of the second update on the tsunami warning long after the earthquake (28 minutes, according to observations); by that time, power failures and similar circumstances reportedly prevented the update from reaching some residents. Also, observed data from tidal meters that were located off the coast were not fully reflected in the second warning. Furthermore, shortly after the earthquake, some wave meters reported a fluctuation of "20 centimetres (7.9 in)", and this value was broadcast throughout the mass media and the warning system, which caused some residents to underestimate the danger of their situation and even delayed or suspended their evacuation. [189][190]

In response to the aforementioned shortcomings in the tsunami warning system, JMA began an investigation in 2011 and updated their system in 2013. In the updated system, for a powerful earthquake that is capable of causing the JMA magnitude scale to saturate, no quantitative prediction will be released in the initial warning; instead, there will be words that describe the situation's emergency. There are plans to install new teleseismometers with the ability to measure larger earthquakes, which would allow the calculation of a quake's moment magnitude scale in a timely manner. JMA also implemented a simpler empirical method to integrate, into a tsunami warning, data from GPS tidal meters as well as from undersea water pressure meters, and there are plans to install more of these meters and to develop further technology to utilize data observed by them. To prevent under-reporting of tsunami heights, early quantitative observation data that are smaller than the expected amplitude will be overridden and the public will instead be told that the situation is under observation. About 90 seconds after an earthquake, an additional report on the possibility of a tsunami will also be included in observation reports, in order to warn people before the JMA magnitude can be calculated. [189][190]

#### **Elsewhere across the Pacific**

The Pacific Tsunami Warning Center (PTWC) in Hawaii issued tsunami watches and announcements for locations in the Pacific. At 07:30 UTC, PTWC issued a widespread tsunami warning covering the entire Pacific Ocean. [191][192] Russia evacuated 11,000 residents from coastal areas of the Kuril Islands. [193] The United States National Tsunami Warning Center issued a tsunami warning for the coastal areas in most of California, all of Oregon, and the western part of Alaska, and a tsunami advisory covering the Pacific coastlines of most of Alaska, and all of Washington and British Columbia, Canada. [194][195] In California and Oregon, up to 2.4 m-high (7.9 ft) tsunami waves hit some areas, damaging docks and harbors



A <u>Bonin petrel</u> trapped in tsunami debris on <u>Midway Atoll</u> before being rescued

and causing over US\$10 million in damage. [196] In Curry County, Oregon, US\$7 million in damage occurred including the destruction of 1,100 m (3,600 ft) of docks at the Brookings harbor; the county received over US\$1 million in FEMA emergency grants from the US Federal Government.

[197] Surges of up to 1 m (3 ft 3 in) hit <u>Vancouver Island</u> in Canada<sup>[195]</sup> prompting some evacuations, and causing boats to be banned from the waters surrounding the island for 12 hours following the wave strike, leaving many island residents in the area without means of getting to work. [198][199]



Fishing boats that were moved to higher ground in anticipation of tsunami arrival, in Pichilemu, Chile

In the <u>Philippines</u>, waves up to 0.5 m (1 ft 8 in) high hit the eastern seaboard of the country. Some houses along the coast in <u>Jayapura</u>, <u>Indonesia</u> were destroyed. [200] Authorities in <u>Wewak</u>, <u>East Sepik</u>, Papua New Guinea evacuated 100 patients from the city's Boram Hospital before it was hit by waves, causing an estimated US\$4 million in damage. [201] Hawaii estimated damage to public infrastructure alone at US\$3 million, with damage to private properties, including resort hotels such as <u>Four Seasons Resort Hualalai</u>, estimated at tens of millions of dollars. [202] It was reported that a 1.5 mhigh (4.9 ft) wave completely submerged <u>Midway Atoll</u>'s reef inlets and Spit Island, killing more than 110,000 nesting seabirds at the <u>Midway Atoll National Wildlife Refuge</u>. [203]

Some other South Pacific countries, including <u>Tonga</u> and New Zealand, and US territories <u>American Samoa</u> and <u>Guam</u>, experienced larger-than-normal waves, but did not report any major damage. [204] However, in Guam some roads were closed off and people were evacuated from low-lying areas. [205]

Along the Pacific Coast of Mexico and South America, tsunami surges were reported, but in most places caused little or no damage. Peru reported a wave of 1.5 m (4 ft 11 in) and more than 300 homes damaged. The surge in Chile was large enough to damage more than 200 houses, with waves of up to 3 m (9.8 ft). Packed In the Galápagos Islands, 260 families received assistance following a 3 m (9.8 ft) surge which arrived 20 hours after the earthquake, after the tsunami warning had been lifted. There was a great deal of damage to buildings on the islands and one man was injured but there were no reported fatalities.



A Japanese Boat that <u>washed</u>
<u>ashore</u> on the west coast of the
<u>United States</u>, now preserved at the
Columbia River Maritime Museum

After a 2 m (6 ft 7 in) high surge hit Chile, it was reported that the reflection from those surges traveled *back* across the Pacific, causing a 30–60 cm (12–24 in) surge in Japan, 47–48 hours after the earthquake, according to observation from multiple <u>tide</u> gauges, including in Onahama, Owase, and Kushimoto. [213][214]

The tsunami broke <u>icebergs</u> off the <u>Sulzberger Ice Shelf</u> in <u>Antarctica</u>, 13,000 km (8,100 mi) away. The main iceberg measured 9.5 km  $\times$  6.5 km (5.9 mi  $\times$  4.0 mi) (approximately the area of <u>Manhattan Island</u>) and about 80 m (260 ft) thick. A total of 125 km<sup>2</sup> (48 sq mi; 31,000 acres) of ice broke away. [215][216]

As of April 2012, wreckage from the tsunami spread around the world, including a <u>soccer</u> ball which was found in Alaska's <u>Middleton Island</u> and a Japanese motorcycle found in British Columbia, Canada. [217][218]

#### **Norway**

On the day of the earthquake, the waters of several <u>fjords</u> across Norway appeared to seethe as if boiling, and formed waves that rolled onto shores, most prominently in <u>Sognefjorden</u>, where the phenomenon was caught on film. After two years of research, scientists concluded that the massive earthquake also triggered these surprise <u>seiche</u> waves thousands of miles away. [219][220]

# **Casualties**

## **Japan**

#### **Key statistics**

The official figures released in 2021 reported 19,759 deaths, [222] 6,242 injured, [223] and 2,553 people missing. [224] There were 10,567 deaths in Miyagi, 5,145 in Iwate, 3,920 in Fukushima, 66 in Ibaraki, 22 in Chiba, eight in Tokyo, six in Kanagawa, four in Tochigi, three each in Aomori and Yamagata, and one each in Gunma, Saitama and Hokkaido. [43] The leading causes of death were drowning (90.64% or 14,308 bodies), burning (0.9% or 145 bodies) and others (4.2% or 667 bodies, mostly crushed by heavy objects). [221] Injuries related to nuclear exposure or the discharge of radioactive water in Fukushima are difficult to trace as 60% of the 20,000 workers on-site declined to participate in state-sponsored free health checks. [225]



VA-TF1 Rescue team from Fairfax County, Virginia searching for survivors in Kamaishi, Iwate Prefecture. Snow arrived minutes before or after the tsunami, depending on locations. [41]

Elderly aged over 60 account for 65.8% of all deaths, as shown on the table to the right. [221] In particular, in the Okawa Elementary School tragedy in which 84 drowned, it was discovered that in the wake of the tsunami, young housewives who wanted to pick up their children to high ground

found their voices drowned out by retired, elderly, male villagers, who preferred to stay put at the school, which was a sea-level evacuation site meant for earthquakes but not tsunamis. <u>Richard Lloyd Parry</u> concluded the tragedy to be "the ancient dialogue [...] between the entreating voices of women, and the oblivious, overbearing dismissiveness of old men". [226]

Age	Among all deaths [221]
<9	3.0%
10–19	2.7%
20–29	3.4%
30–39	5.5%
40–49	7.3%
50–59	12.3%
60–69	19.2%
70–79	24.5%
>80	22.1%

For the purpose of relief fund, an "earthquake-related death" was defined to include "Physical and mental fatigue caused by life in temporary shelter", "Physical and mental fatigue caused by evacuation", "Delayed treatment due to an inoperative hospital", "Physical and mental fatigue caused by stress from the earthquake and tsunami". A few cases of suicide are also included. Most of these deaths occurred during the first six months after the earthquake and the number dropped thereafter, but as time has passed, the number has continued

to increase. Most of these deaths occurred in Fukushima Prefecture, where the prefectural government has suggested that they could be due to evacuations caused by the Fukushima Daiichi nuclear disaster. Within Fukushima Prefecture, these indirect casualties have already resulted in more deaths than the number of people killed

directly by earthquake and tsunami.[228][229]

# Others

[230]

Save the Children reports that as many as 100,000 children were uprooted from their homes, some of whom were separated from their families because the earthquake occurred during the school day. [231] 236 children were orphaned in the prefectures of Iwate, Miyagi and Fukushima by the disaster;

Places with most deaths [43]

Prefecture	Municipality	Deaths	Missing
Miyagi	Ishinomaki City	3,553	418
lwate	Rikuzentakata City	1,606	202
Miyagi	Kesennuma City	1,218	214
Miyagi	Higashimatsushima City	1,132	23
Fukushima	Minamisoma City	1,050	111
lwate	Kamaishi City	994	152
Miyagi	Natori City	954	38
Miyagi	Sendai City	923	27
lwate	Ōtsuchi Town	856	416
Miyagi	Yamamoto Town	701	17
lwate	Yamada Town	687	145
Miyagi	Minamisanriku Town	620	211
Miyagi	Onagawa Town	615	257

[232][233] 1,580 children lost either one or both parents, [234] 846 in Miyagi, 572 in Iwate, and 162 in Fukushima. [235] The quake and tsunami killed 378 elementary, middle-school, and high school students and left 158 others missing. [236] One elementary school in Ishinomaki, Miyagi, Okawa Elementary School, lost 74 of 108 students and 10 of 13 teachers in the tsunami due to poor decision making in evacuation. [41][237][238][239]

The Japanese Foreign Ministry confirmed the deaths of nineteen foreigners. [240] Among them were two English teachers from the United States affiliated with the Japan Exchange and Teaching Program; [241] a Canadian missionary in Shiogama; [242] and citizens of China, North and South Korea, Taiwan, Pakistan and the Philippines.

By 9:30 UTC on 11 March 2011, Google Person Finder, which was previously used in the <u>Haitian</u>, <u>Chilean</u>, and <u>Christchurch</u>, New <u>Zealand</u> earthquakes, was collecting information about survivors and their locations. [243][244]

Japanese funerals are normally elaborate Buddhist ceremonies that entail cremation. The thousands of bodies, however, exceeded the capacity of available crematoriums and morgues, many of them damaged, and there were shortages of both kerosene—each cremation requires 50 litres—and dry ice for preservation. The single crematorium in Higashimatsushima, for example, could only handle four bodies a day, although hundreds were found there. Governments and the military were forced to bury many bodies in hastily dug mass graves with rudimentary or no rites, although relatives of the deceased were promised that they would be cremated later.

As of 27 May 2011, three Japan Ground Self-Defense Force members had died while conducting relief operations in  $T\bar{o}hoku.^{\boxed{[250]}}$  As of March 2012, the Japanese government had recognized 1,331 deaths as indirectly related to the earthquake, such as caused by harsh living conditions after the disaster. As of 30 April 2012, 18 people had died and 420 had been injured while participating in disaster recovery or clean-up efforts.  $\boxed{[252]}$ 

#### **Overseas**

The tsunami was reported to have caused several deaths outside Japan. One man was killed in <u>Jayapura</u>, <u>Papua</u>, Indonesia after being swept out to sea. [13] A man who is said to have been attempting to photograph the oncoming tsunami at the mouth of the <u>Klamath River</u>, south of <u>Crescent City</u>, <u>California</u>, was swept out to sea. [253] His body was found on 2 April 2011 along Ocean Beach in Fort Stevens State Park, Oregon, 530 km (330 mi) to the north. [14]

# **Damage and effects**

The degree and extent of damage caused by the earthquake and resulting tsunami were enormous, with most of the damage being caused by the tsunami. Video footage of the towns that were worst affected shows little more than piles of rubble, with almost no parts of any structures left standing. 

[254] Estimates of the cost of the damage range well into the tens of billions of US dollars; beforeand-after satellite photographs of devastated regions show immense damage to many regions. 

[256] Although Japan has invested the equivalent of billions of dollars on anti-tsunami seawalls

which line at least 40% of its 34,751 km (21,593 mi) coastline and stand up to 12 m (39 ft) high, the tsunami simply washed over the top of some seawalls, collapsing some in the process. [257]







Panorama of Rikuzentakata

Japan's <u>National Police Agency</u> said on 3 April 2011, that 45,700 buildings were destroyed and 144,300

were damaged by the quake and tsunami. The damaged buildings included 29,500 structures in Miyagi Prefecture, 12,500 in Iwate Prefecture and 2,400 in Fukushima Prefecture. Three hundred hospitals with 20 beds or more in Tōhoku were damaged by the disaster, with 11 being completely destroyed. The earthquake and tsunami created an estimated 24–25 million tons of rubble and debris in Japan. [260][261]

A report by the National Police Agency of Japan on 10 September 2018 listed 121,778 buildings as "total collapsed", with a further 280,926 buildings "half collapsed", and another 699,180 buildings "partially damaged". [262] The earthquake and tsunami also caused extensive and severe structural damage in north-eastern Japan, including heavy damage to roads and railways as well as fires in many areas, and a dam collapse. [40][263] Japanese Prime Minister Naoto Kan said, "In the 65 years after the end of World War II, this is the toughest and the most difficult crisis for Japan." [264] Around 4.4 million households in northeastern Japan were left without electricity and 1.5 million without water. [265]

An estimated 230,000 automobiles and trucks were damaged or destroyed in the disaster. As of the end of May 2011, residents of Iwate, Miyagi, and Fukushima prefectures had requested the deregistration of 15,000 vehicles, meaning that the owners of those vehicles were writing them off as unrepairable or unsalvageable. [266]

#### Weather conditions

Low temperature and <u>snowfall</u> were major concerns after the earthquake. Snow arrived minutes before or after the tsunami, depending on locations. In <u>Ishinomaki</u>, the city which suffered the most deaths, a temperature of 0 °C (32 °F) was measured, and it began to snow within a couple of hours of the earthquake. Major snow fell again on 16 March, and intermittently in the coming weeks. and intermittently in the coming weeks. March was the coldest of that month, recording -4 to 6 °C (25 to 43 °F) in <u>Sendai</u>. Photos of city ruins covered with snow were featured in various photo albums in international media, including <u>NASA</u>. [270][271][272]



Snowfall in <u>Ishinomaki</u>, 16 March. Snow fell across several areas where the tsunami struck, further worsening the conditions and hampering rescue efforts.

#### Waste

The tsunami produced huge amounts of debris: estimates of 5 million tonnes of waste were reported by the <u>Japanese Ministry of the Environment</u>. Some of this waste, mostly plastic and <u>styrofoam</u> washed up on the coasts of Canada and the United States in late 2011. Along the west coast of the United States, this increased the amount of litter by a factor of ten and may have transported alien species. [273]

#### **Ports**

All of Japan's ports were briefly shut down after the earthquake, though the ones in Tokyo and southwards soon reopened. Fifteen ports were located in the disaster zone. The north eastern ports of Hachinohe, Sendai, Ishinomaki and Onahama were destroyed, while the <u>Port of Chiba</u> (which serves the hydrocarbon industry) and Japan's ninth-largest container port at <u>Kashima</u> were also affected, though less severely. The ports at <u>Hitachinaka</u>, Hitachi, Soma, Shiogama, Kesennuma, Ofunato, Kamashi and Miyako were also damaged and closed to ships. [274] All 15 ports reopened to limited ship traffic by 29 March 2011. [275] A total of 319 fishing ports, about 10% of Japan's fishing ports, were damaged in the disaster. [276] Most were restored to operating condition by 18 April 2012. [277]



A damaged crane stands next to a ship lifted onto the docks at <u>Sendai</u>'s port.

The <u>Port of Tokyo</u> suffered slight damage; the effects of the quake included visible smoke rising from a building in the port with parts of the port areas being flooded, including <u>soil liquefaction</u> in Tokyo Disneyland's parking lot. [278][279]

#### Dams and water problems

The Fujinuma irrigation dam in Sukagawa ruptured, [280] causing flooding and the washing away of five homes. [281] Eight people were missing and four bodies were discovered by the morning. [282][283][284] Reportedly, some locals had attempted to repair leaks in the dam before it completely failed. [285] On 12 March 252 dams were inspected and it was discovered that six embankment dams had shallow cracks on their crests. The reservoir at one concrete gravity dam suffered a small nonserious slope failure. All damaged dams are functioning with no problems. Four dams within the quake area were unreachable. [286]



Dam failure at Fujinuma

In the immediate aftermath of the calamity, at least 1.5 million households were reported to have lost access to water supplies.  $^{[265][287]}$  By 21 March 2011, this number fell to 1.04 million.  $^{[288]}$ 

#### **Electricity**

According to the Japanese trade ministry, around 4.4 million households served by Tōhoku Electric Power (TEP) in northeastern Japan were left without electricity. [289] Several nuclear and conventional power plants went offline, reducing the Tokyo Electric Power Company's (TEPCO) total capacity by 21 GW. [290] Rolling blackouts began on 14 March due to power shortages caused by the earthquake. [291] TEPCO, which normally provides approximately 40 GW of electricity, announced that it could only provide about 30 GW, because 40% of the electricity used in the greater Tokyo area was supplied by reactors in the Niigata and Fukushima prefectures. [292] The reactors at the Fukushima Daiichi and Fukushima Dai-ni plants were automatically taken offline when the first earthquake occurred and sustained major damage from the earthquake and subsequent tsunami. Rolling blackouts of approximately three hours were experienced throughout April and May while TEPCO scrambled to find a temporary power



Geographic divide between 50 hertz systems and 60 hertz systems in Japan's electricity distribution network

solution. The blackouts affected Tokyo, <u>Kanagawa</u>, Eastern <u>Shizuoka</u>, <u>Yamanashi</u>, <u>Chiba</u>, <u>Ibaraki</u>, <u>Saitama</u>, <u>Tochigi</u>, and <u>Gunma</u> prefectures. [293] Voluntary reductions in electricity use by consumers in the Kanto area helped reduce the predicted frequency and duration of the blackouts. [294] By 21 March 2011, the number of households in the north without electricity fell to 242,927. [288]



A damaged <u>transmission tower</u> and severed power lines in <u>Minamisōma</u>, Fukushima

Tōhoku Electric Power was not able to provide the Kanto region with additional power because TEP's power plants were also damaged in the earthquake. Kansai Electric Power Company (Kepco) could not share electricity, because its system operated at 60 hertz, whereas TEPCO and TEP operate their systems at 50 hertz; the disparity is due to early industrial and infrastructure development in the 1880s that left Japan without a unified national power grid. [295] Two substations, one in Shizuoka Prefecture and one in Nagano Prefecture, were able to convert between frequencies and transfer electricity from Kansai to Kanto and Tōhoku, but their capacity was limited to 1 GW. With damage to so many power plants, it was feared it might be years before a long-term solution could be


#### found.[296]

To help alleviate the shortage, three steel manufacturers in the Kanto region contributed electricity produced by their in-house conventional power stations to TEPCO for distribution to the general public. Sumitomo Metal Industries could produce up to 500 MW, JFE Steel 400 MW, and Nippon Steel 500 MW of electric power. [297] Auto and auto parts makers in Kanto and Tōhoku agreed in May 2011 to operate their factories on Saturdays and Sundays and close on Thursdays and Fridays to help alleviate electricity shortages during the summer of 2011. [298] The public and other companies were also encouraged to conserve electricity in the 2011 summer months (Setsuden). [299]

The expected electricity crisis in 2011 summer was successfully prevented thanks to all the setsuden measures. Peak electricity consumption recorded by TEPCO during the period was 49.22GW, which is 10.77GW (18%) lower than the peak consumption in the previous year. Overall electricity consumption during July and August was also 14% less than in the previous year. [300] The peak electricity consumption within TEP's area was 12.46GW during the 2011 summer, 3.11GW (20%) less than the peak consumption in the previous year, and the overall consumption have been reduced by 11% in July with 17% in August compared to previous year. [301][302][303] The Japanese government continued to ask the public to conserve electricity until 2016, when it is predicted that the supply will be sufficient to meet demand, thanks to the deepening of the mindset to conserve electricity among corporate and general public, addition of new electricity providers due to the electricity liberalization policy, increased output from renewable energy as well as fossil fuel power stations, as well as sharing of electricity between different electricity companies. [304] [305][306]

### Oil, gas and coal

A 220,000-barrel (35,000 m³)-per-day<sup>[307]</sup> oil refinery of Cosmo Oil Company was set on fire by the quake at Ichihara, Chiba Prefecture, to the east of Tokyo.<sup>[308][309]</sup> It was extinguished after ten days, injuring six people, and destroying storage tanks.<sup>[310]</sup> Other refineries halted production due to safety checks and power loss.<sup>[311][312]</sup> In Sendai, a 145,000-barrel (23,100 m³)-per-day refinery owned by the largest refiner in Japan, JX Nippon Oil & Energy, was also set ablaze by the quake.<sup>[307]</sup> Workers were evacuated,<sup>[313]</sup> but tsunami warnings hindered efforts to extinguish the fire until 14 March, when officials planned to do so.<sup>[307]</sup>



Fire at the Cosmo Oil refinery in Ichihara

An analyst estimates that consumption of various types of oil may increase by as much as 300,000 barrels (48,000 m³) per day (as well as LNG), as back-up power plants burning fossil fuels try to compensate for the loss of 11 GW of Japan's nuclear power capacity. [314][315]

The city-owned plant for importing <u>liquefied natural gas</u> in Sendai was severely damaged, and supplies were halted for at least a month.<sup>[316]</sup>

In addition to refining and storage, several power plants were damaged. These include Sendai #4, New-Sendai #1 and #2, Haranomachi #1 and #2, Hirono #2 and #4 and Hitachinaka  $\#1.^{\boxed{[317]}}$ 



An aerial view of the smoke from the Sendai Nippon Oil refinery

### **Nuclear power plants**

The Fukushima Daiichi, Fukushima Daini, Onagawa Nuclear Power Plant and Tōkai nuclear power stations, consisting of a total eleven reactors, were automatically shut down following the earthquake. Higashidōri, also on the northeast coast, was already shut down for a periodic inspection. Cooling is needed to remove decay heat after a Generation II reactor has been shut down, and to maintain spent fuel pools. The backup cooling process is powered by emergency diesel generators at the plants and at Rokkasho nuclear reprocessing plant. At Fukushima Daiichi and Daini, tsunami waves overtopped seawalls and destroyed diesel backup power systems, leading to severe problems at Fukushima Daiichi, including three large explosions and radioactive leakage. Subsequent analysis found that many Japanese nuclear plants, including Fukushima Daiichi, were not adequately protected against tsunamis. Over 200,000 people were evacuated.

The <u>discharge of radioactive water in Fukushima</u> was confirmed in later analysis at the three reactors at <u>Fukushima I</u> (Units 1, 2, and 3), which suffered meltdowns and continued to leak coolant water. [49]

The aftershock on 7 April caused the loss of external power to Rokkasho Reprocessing Plant and Higashidori Nuclear Power Plant but backup generators were functional. <u>Onagawa Nuclear Power Plant</u> lost three of its four external power lines and temporarily lost cooling function in its spent fuel pools for "20 to 80 minutes". A spill of "up to 3.8 litres" of radioactive water also occurred at Onagawa following the aftershock. <u>[322]</u> A report by the <u>IAEA</u> in 2012 found that the <u>Onagawa Nuclear Power Plant had remained largely undamaged. <u>[323]</u></u>

In 2013, only two nuclear reactors in Japan had been restarted since the 2011 shutdowns. In February 2019, there were 42 operable reactors in Japan. Of these, only nine reactors in five power plants were operating after having been restarted post-2011. [324]

#### Fukushima meltdowns

Japan declared a state of emergency following the failure of the cooling system at the Fukushima Daiichi Nuclear Power Plant, resulting in the evacuation of nearby residents. [325][326][327] Officials from the Japanese Nuclear and Industrial Safety Agency reported that radiation levels inside the plant were up to 1,000 times normal levels, [328] and that radiation levels outside the plant were up to eight times normal levels. [329] Later, a state of emergency was also declared at the Fukushima Daini nuclear power plant about 11 km (6.8 mi) south. [330] Experts described the Fukushima disaster was not as bad as the Chernobyl disaster, but worse than the Three Mile Island accident. [331]



A loose cow roaming through

Namie, Fukushima after the area
was evacuated

The discharge of radioactive water of the Fukushima Daiichi Nuclear Power Plant was later detected in tap water. Radioactive iodine was detected in the tap water in Fukushima, Tochigi, Gunma, Tokyo, Chiba, Saitama, and Niigata, and radioactive caesium in the tap water in Fukushima, Tochigi and Gunma. [332][333][334] Radioactive caesium, iodine, and strontium were also detected in the soil in some places in Fukushima. There may be a need to replace the contaminated soil. [336] Many radioactive hotspots were found outside the evacuation zone, including Tokyo. [337] Radioactive contamination of food products were detected in several places in Japan. [338] In 2021, the Japanese cabinet finally approved the dumping of radioactive water in Fukushima into the Pacific Ocean over a course of 30 years, with full support of IAEA. [339]

#### Incidents elsewhere

A fire occurred in the turbine section of the <u>Onagawa Nuclear Power Plant</u> following the earthquake. The blaze was in a building housing the turbine, which is sited separately from the plant's reactor, and was soon extinguished. The plant was shut down as a precaution. [342]

On 13 March the lowest-level state of emergency was declared regarding the Onagawa plant as radioactivity readings temporarily exceeded allowed levels in the area of the plant. Tōhoku Electric Power Co. stated this may have been due to radiation from the Fukushima Daiichi nuclear accidents but was not from the Onagawa plant itself. [346]

As a result of the 7 April aftershock, Onagawa Nuclear Power Plant lost three of four external power lines and lost cooling function for as much as 80 minutes. A spill of a couple of litres of radioactive water occurred at Onagawa. [322]

The number 2 reactor at <u>Tōkai Nuclear Power Plant</u> was shut down automatically. On 14 March it was reported that a cooling system pump for this reactor had stopped working; however, the Japan Atomic Power Company stated that there was a second operational pump sustaining the cooling systems, but that two of three diesel generators used to power the cooling system were out of order. Salas

#### **Transport**

Japan's transport network suffered severe disruptions. Many sections of <u>Tōhoku Expressway</u> serving northern Japan were damaged. The expressway did not reopen to general public use until 24 March 2011. [349][350] All railway services were suspended in Tokyo, with an estimated 20,000 people stranded at major stations across the city. [351] In the hours after the earthquake, some train services were resumed. [352] Most Tokyo area train lines resumed full service by the next day—12 March. [353] Twenty thousand stranded visitors spent the night of 11–12 March inside Tokyo Disneyland. [354]



A highway bridge damaged and severed

A tsunami flooded <u>Sendai Airport</u> at 15:55 JST, [148] about one hour after the initial quake, causing severe damage. <u>Narita</u> and <u>Haneda Airport</u> both briefly suspended operations after the quake, but suffered little damage and reopened within 24 hours. [279] Eleven airliners bound for Narita were diverted to nearby Yokota Air Base. [355][356]

Various train services around Japan were also canceled, with <u>JR East</u> suspending all services for the rest of the day. [357] Four trains on coastal lines were reported as being out of contact with operators; one, a four-car train on the Senseki Line, was found to have derailed, and its occupants



Remains of Shinchi Station

were rescued shortly after 8 am the next morning. [358] Minami-Kesennuma Station on the Kesennuma Line was obliterated save for its platform; [359] 62 of 70 (31 of 35) JR East train lines suffered damage to some degree; [275] in the worst-hit areas, 23 stations on 7 lines were washed away, with damage or loss of track in 680 locations and the 30-km radius around the Fukushima Daiichi nuclear plant unable to be assessed. [360]

There were no derailments of <u>Shinkansen</u> bullet train services in and out of Tokyo, but their services were also suspended. [279] The <u>Tokaido Shinkansen</u> resumed limited service late in the day and was back to its normal schedule by the next day, while the Jōetsu and Nagano Shinkansen resumed services late

on 12 March. Services on Yamagata Shinkansen resumed with limited numbers of trains on 31 March. [361]

Derailments were minimized because of an <u>early warning system that detected the earthquake</u> before it struck. The system automatically stopped all high-speed trains, which minimized the damage. [362]

The <u>Tōhoku Shinkansen</u> line was worst hit, with JR East estimating that 1,100 sections of the line, varying from collapsed station roofs to bent power pylons, would need repairs. Services on the Tōhoku Shinkansen partially resumed only in Kantō area on 15 March, with one round-trip service per hour between <u>Tokyo</u> and <u>Nasu-Shiobara</u>, and <u>Tōhoku area service partially resumed on 22 March between <u>Morioka</u> and <u>Shin-Aomori</u>. Services on <u>Akita Shinkansen</u> resumed with limited numbers of trains on 18 March. Service between Tokyo and <u>Shin-Aomori</u> was restored by May, but at lower speeds due to ongoing restoration work; the pre-earthquake timetable was not reinstated until late September.</u>

The rolling blackouts brought on by the crises at the nuclear power plants in Fukushima had a profound effect on the rail networks around Tokyo starting on 14 March. Major railways began running trains at 10–20 minute intervals, rather than the usual 3–5 minute intervals, operating some lines only at rush hour and completely shutting down others; notably, the Tōkaidō Main Line, Yokosuka Line, Sōbu Main Line and Chūō-Sōbu Line were all stopped for the day. This led to near-paralysis within the capital, with long lines at train stations and many people unable to come to work or get home. Railway operators gradually increased capacity over the next few days, until running at approximately 80% capacity by 17 March and relieving the worst of the passenger congestion.

#### **Telecommunications**

Cellular and landline phone service suffered major disruptions in the affected area. [368] Immediately after the earthquake cellular communication was jammed across much of Japan due

to a surge of network activity. On the day of the quake itself American broadcaster NPR was unable to reach anyone in Sendai with a working phone or access to the Internet.[369] Internet services were largely unaffected in areas where basic infrastructure remained, despite the earthquake having damaged portions several undersea cable systems landing in





A <u>KiHa 40 series</u> train washed away uphill from <u>Onagawa Station</u> (left) and a damaged utility pole in Ishinomaki

the affected regions; these systems were able to reroute around affected segments onto redundant links. [370][371] Within Japan, only a few websites were initially unreachable. [372] Several Wi-Fi hotspot providers reacted to the quake by providing free access to their networks, [372] and some American telecommunications and VoIP companies such as AT&T, Sprint, Verizon, [373] T-Mobile [374] and VoIP companies such as netTALK [375] and Vonage [376] have offered free calls to (and in some cases, from) Japan for a limited time, as did Germany's Deutsche Telekom. [377]

#### **Defense**

Matsushima Air Field of the Japan Self-Defense Force in Miyagi Prefecture received a tsunami warning, and the airbase public address 'Tanoy' was used to give the warning: 'A tsunami is coming evacuate to the third floor.' Shortly after the warning the airbase was struck by the tsunami, flooding the base. There was no loss of life, although the tsunami resulted in damage to all 18 Mitsubishi F-2 fighter jets of the 21st Fighter Training Squadron. [378][379][380] Twelve of the aircraft were scrapped, while the remaining six were slated for repair at a cost of 80 billion yen (\$1 billion), exceeding the original cost of the aircraft. [381] After the tsunami, elements of the Japanese Maritime Self-Defence Force put to sea without orders and started rescuing those who had been washed out to sea. Tsunami plans were for the Japanese Self-Defence Force assets to be led, directed, and coordinated by local civic governments. However, the earthquake destroyed town halls (the seat of local municipal government), police, and fire services in many places, so the military not only had to respond to but also command rescues.

#### **Cultural properties**

754 <u>cultural properties</u> were damaged across nineteen prefectures, including five <u>National Treasures</u> (at <u>Zuigan-ji</u>, <u>Ōsaki Hachiman-gū</u>, <u>Shiramizu Amidadō</u>, and <u>Seihaku-ji</u>); 160 <u>Important Cultural Properties</u> (including at Sendai Tōshō-gū, the Kōdōkan, and Entsū-in, with its Western

decorative motifs); 144 Monuments of Japan (including Matsushima, Takata-matsubara, Yūbikan, and the Site of Tagajō); six Groups of Traditional Buildings; and four Tangible Folk Cultural Properties. Important Stone monuments at the UNESCO World Heritage Site: Shrines and Temples of Nikkō were toppled. [382][383][384] In Tokyo, there was damage to Koishikawa Kōrakuen, Rikugien, Hamarikyū Onshi Teien, and the walls of Edo Castle. [385] Information on the condition of collections held by museums, libraries and archives is still incomplete. [386] There was no damage to the Historic Monuments and Sites of Hiraizumi in Iwate Prefecture, and the recommendation for their inscription on the UNESCO World Heritage List in June was seized upon as a symbol of international recognition and recovery. [387]



### **Aftermath**

The aftermath of the earthquake and tsunami included a humanitarian crisis and a major economic impact. The tsunami resulted in over 340,000 displaced people in the Tōhoku region, and shortages of food, water, shelter, medicine, and fuel

Damage to a <u>traditional lantern</u> at <u>Tokiwa shrine</u> in <u>Mito City</u>

for survivors. In response, the Japanese government mobilized the Self-Defence Forces (under Joint Task Force – Tōhoku, led by Lieutenant General <u>Eiji Kimizuka</u>), while many countries sent search and rescue teams to help search for survivors. Aid organizations in Japan and worldwide responded, with the Japanese Red Cross reporting \$1 billion in donations. The economic impact included immediate problems, with industrial production suspended in many factories, and the longer term issue of the cost of rebuilding, which has been estimated at ¥10 trillion (\$122 billion). In comparison to the <u>1995 Great Hanshin earthquake</u>, the East Japan earthquake brought serious damage to an extremely wide range. [388]

The aftermath of the twin disasters left Japan's coastal cities and towns with nearly 25 million tons of debris. In Ishinomaki alone, there were 17 trash collection sites 180 metres (590 ft) long and at least 4.5 metres (15 ft) high. An official in the city's government trash disposal department estimated that it would take three years to empty these sites. [389]

In April 2015, authorities off the coast of <u>Oregon</u> discovered debris that was thought to be from a boat destroyed during the tsunami. The cargo contained <u>yellowtail amberjack</u>, a species of fish that lives off the coast of Japan, still alive. KGW estimates that more than 1 million tons of debris still remain in the Pacific Ocean. [390]

In February 2016, a memorial was inaugurated by two architects for the victims of the disaster, consisting of a 6.5-square-metre structure on a hillside between a temple and a cherry tree in Ishinomaki. [391]






Emergency vehicles staging in the ruins of <u>Otsuchi</u> following the tsunami

Anti-nuclear protest following the disaster

# Scientific and research response

Seismologists anticipated a very large quake would strike in the same place as the 1923 Great Kantō earthquake—in the Sagami Trough, southwest of Tokyo. [392][393] The Japanese government had tracked plate movements since 1976 in preparation for the so-called Tokai earthquake, predicted to take place in that region. [394] However, occurring as it did 373 km (232 mi) north east of Tokyo, the Tōhoku earthquake came as a surprise to seismologists. While the Japan Trench was known for creating large quakes, it had not been expected to generate quakes above an 8.0



Fukushima radiation comparison to other incidents and standards, with graph of recorded radiation levels and specific accident events (Note: Does not include all radiation readings from Fukushima Daini site.)

magnitude. [393][394] The Headquarters for Earthquake Research Promotion set up by the Japanese government then reassessed the long-term risk of trench-type earthquakes around Japan, and it was announced in November 2011 that research on the 869 Sanriku earthquake indicated that a similar earthquake with a magnitude of  $M_w$  8.4–9.0 would take place off the Pacific coast of

northeastern Japan, on average, every 600 years. Also, a tsunami-earthquake with a <u>tsunami</u> magnitude scales (Mt) between 8.6 and 9.0 (Similar to the <u>1896 Sanriku earthquake</u>, the Mt for the <u>2011 Tōhoku earthquake</u> was 9.1–9.4) had a 30% chance to occur within 30 years. [395][396]

The quake gave scientists the opportunity to collect a large amount of data to model the seismic events that took place in great detail. This data is expected to be used in a variety of ways, providing unprecedented information about how buildings respond to shaking, and other effects. Gravimetric data from the quake have been used to create a model for increased warning time compared to seismic models, as gravity fields travel faster than seismic waves. [398]

Researchers have also analysed the economic effects of this earthquake and have developed models of the nationwide propagation via interfirm supply networks of the shock that originated in the Tōhoku region. [399][400]

After the full extent of the disaster was known, researchers soon launched a project to gather all digital material relating to the disaster into an online searchable archive to form the basis of future research into the events during and after the disaster. The Japan Digital Archive is presented in English and Japanese and is hosted at the Reischauer Institute of Japanese Studies at <u>Harvard University</u> in Cambridge, Massachusetts. Some of the first research to come from the archive was a <u>2014</u> paper from the Digital Methods Initiative in Amsterdam about patterns of <u>Twitter</u> usage around the time of the disaster.

After the 2011 disaster, the <u>United Nations International Strategy for Disaster Reduction</u> held its <u>World Conference on Disaster Risk Reduction</u> in Tohoku in March 2015, which produced the <u>Sendai Framework</u> document to guide efforts by international development agencies to act before disasters instead of reacting to them after the fact. At this time Japan's Disaster Management Office (Naikakufu Bosai Keikaku) published a bi-lingual guide in Japanese and English, *Disaster Management in Japan*, to outline the several varieties of natural disaster and the preparations being made for the eventuality of each. In the fall of 2016, Japan's National Research Institute for Earth Science and Disaster Resilience (NIED; Japanese abbreviation, Bosai Kaken; full name Bousai Kagaku Gijutsu Kenkyusho) launched the online interactive "Disaster Chronology Map for Japan, 416–2013" (map labels in Japanese) to display in visual form the location, disaster time, and date across the islands.

The <u>Japan Trench Fast Drilling Project</u>, a scientific expedition conducted in 2012–2013, drilled ocean-floor boreholes through the fault zone of the earthquake and gathered important data about the rupture mechanism and physical properties of the fault that caused the 2011 earthquake and tsunami. [401][402]

### **Ecological research**

The 2011 Tōhoku earthquake and tsunami had a great environmental impact on Japan's eastern

coast. The rarity and magnitude of the earthquake-tsunami prompted researchers <u>Jotaro Urabe</u>, Takao Suzuki, Tatsuki Nishita, and Wataru Makino to study their immediate ecological impacts on intertidal flat communities at Sendai Bay and the Sanriku Ria coast. Pre- and post-event surveys show a reduction in animal taxon richness and change in taxon composition mainly attributed to the tsunami and its physical impacts. In particular, <u>sessile epibenthic</u> animals and endobenthic animals both decreased in taxon richness. Mobile epibenthic animals, such as hermit crabs, were not as affected. Post-surveys also recorded taxa that were not previously recorded before, suggesting that tsunamis have the potential to introduce species and change taxon composition and local community structure. The long term ecological impacts at Sendai Bay and the greater east coast of Japan require further study. [403]

# See also

#### 3.11 and aftermath

- Nuclear power in Japan § Seismicity
- Seismicity of the Sanriku coast
- Health crisis
- Humanitarian response to the 2011 Tōhoku earthquake and tsunami
- Ryou-Un Maru
- Takashi Shimokawara

#### **Documentaries and commemoration events**

- 3.11: Surviving Japan
- Pray for Japan
- Yuzuru Hanyu Notte Stellata

#### Lists of earthquakes and tsunamis

- Lists of earthquakes
- List of megathrust earthquakes
- List of earthquakes in 2011
- List of earthquakes in Japan
- List of tsunamis

# **Explanatory notes**

1. <u>liit.</u> 'Great earthquake disaster of East Japan'. The Japan Meteorological Agency announced the English name as 'The 2011 off the Pacific coast of Tōhoku Earthquake'. [15][16][17] NHK[18][19] used Tōhoku Kantō Great Earthquake disaster (東北関東大震災, Tōhoku Kantō Daishinsai); Tōhoku-Kantō Great earthquake (東北・関東大地震, Tōhoku-Kantō Daijishin) was used by Kyodo News, [20] the Tokyo Shimbun[21] and the Chunichi Shimbun; [22] East Japan Giant earthquake (東日本巨大地震, Higashi Nihon Kyodaijishin) was used by the Yomiuri Shimbun, [23] Nihon Keizai Shimbun and TV Asahi, [25] and East Japan Great earthquake (東日本大地震, Higashi Nihon Daijishin) was used by Nippon Television, [26] Tokyo FM and TV Asahi, [28] Also known as the 2011 Tōhoku earthquake, [29] the Great

- Sendai earthquake, [30] the Great Tōhoku earthquake, [30] and the great earthquake of 11 March.
- 2. The 2011 Tōhoku earthquake and tsunami has been assigned GLIDE identifier EQ-2011-000028-JPN by the Asian Disaster Reduction Center. [91][92]

# References

- 1. Plate Tectonic Stories: Tohoku Earthquake, Japan (https://www.geolsoc.org.uk/Policy-and-Media/Outreach/Plate-Tectonic-Stories/Outer-Isles-Pseudotachylytes/Tohoku-Earthquake)
- 2. Japan Meteorological Agency. "Information on the 2011 Great East Japan Earthquake" (https://www.jma.go.jp/jma/en/2011\_Earthquake/Information\_on\_2011\_Earthquake.html). Retrieved 22 February 2021.
- 3. Panjamani Anbazhagan; Sushma Srinivas; Deepu Chandran (2011). "Classification of road damage due to earthquakes" (https://link.springer.com/article/10.1007/s11069-011-0025-0). *Nat Hazards.* **60** (2). Springer Science: 425–460. doi:10.1007/s11069-011-0025-0 (https://doi.org/10.1007%2Fs11069-011-0025-0). ISSN 0921-030X (https://www.worldcat.org/issn/0921-030X). Retrieved 16 June 2024.
- 4. "平成23年(2011年)東北地方太平洋沖地震による強震動" (https://www.kyoshin.bosai.go.jp/kyoshin/topics/html20110311144626/main\_20110311144626.html) [About strong ground motion caused by the 2011 off the Pacific coast of Tohoku Earthquake]. Kyoshin Bosai. Retrieved 3 November 2021.
- 5. Japan Meteorological Agency (ed.). "「平成23年(2011年)東北地方太平洋沖地震」について~7年間の地震活動~" (http://www.jma.go.jp/jma/press/1803/08d/1802offtohokueq.pdf) [About 2011 Tōhoku earthquake Seismic activities for 7 years] (PDF). Retrieved 18 June 2018. on 6 March 2018.
- 6. "平成23年(2011年)東北地方太平洋沖地震(東日本大震災)について(第162報)(令和4年3月8日)" (https://web.archive.org/web/20220827123449/https://www.fdma.go.jp/disaster/higas hinihon/items/162.pdf) [Press release no. 162 of the 2011 Tohuku earthquake] (PDF). 総務省消防庁災害対策本部 [Fire and Disaster Management Agency]. Archived from the original (https://www.fdma.go.jp/disaster/higashinihon/items/162.pdf) (PDF) on 27 August 2022. Retrieved 23 September 2022. Page 31 of the PDF file.
- 7. "平成23年(2011年)東北地方太平洋沖地震(東日本大震災)について(第162報)(令和4年3月8日)" (https://web.archive.org/web/20220827123449/https://www.fdma.go.jp/disaster/higashinihon/items/162.pdf) [Press release no. 162 of the 2011 Tohuku earthquake] (PDF). 総務省消防庁災害対策本部 [Fire and Disaster Management Agency]. Archived from the original (https://www.fdma.go.jp/disaster/higashinihon/items/161.pdf) (PDF) on 27 August 2022. Retrieved 23 September 2022. Page 31 of the PDF file.
- 8. "平成23年(2011年)東北地方太平洋沖地震(東日本大震災)について(第162報)(令和4年3月8日)" (https://web.archive.org/web/20220827123449/https://www.fdma.go.jp/disaster/higas hinihon/items/162.pdf) [Press release no. 162 of the 2011 Tohuku earthquake] (PDF). 総務省消防庁災害対策本部 [Fire and Disaster Management Agency]. Archived from the original (https://www.fdma.go.jp/disaster/higashinihon/items/161.pdf) (PDF) on 27 August 2022. Retrieved 23 September 2022. Page 31 of the PDF file.
- 9. "M 9.1 near the east coast of Honshu. Japan" (https://earthquake.usgs.gov/earthquakes/even

- tpage/official20110311054624120\_30#executive). United States Geological Survey (USGS). Archived (https://web.archive.org/web/20110407005101/http://earthquake.usgs.gov/earthquake s/eqinthenews/2011/usc0001xgp/) from the original on 7 April 2011. Retrieved 9 November 2016.
- 10. "震災の揺れは6分間 キラーパルス少なく 東大地震研" (http://www.asahi.com/science/update/0 317/TKY201103170129.html). *Asahi Shimbun*. Japan. 17 March 2011. Archived (https://web.archive.org/web/20110407005044/http://www.asahi.com/science/update/0317/TKY20110317012 9.html) from the original on 7 April 2011. Retrieved 18 March 2011.
- 11. Suzuki, W.; Aoi, S.; Sekiguchi, H.; Kunugi, T. (2012). Source rupture process of the 2011 Tohoku-Oki earthquake derived from strong-motion records (http://www.iitk.ac.in/nicee/wcee/article/WCEE2012\_1650.pdf) (PDF). Proceedings of the fifteenth world conference on earthquake engineering. Lisbon, Portugal. p. 1.
- 12. Amadeo, Kimberly. "How the 2011 Earthquake in Japan Affected the Global Economy" (https://web.archive.org/web/20190513143622/https://www.thebalance.com/japan-s-2011-earthquake-tsunami-and-nuclear-disaster-3305662). *The Balance*. Archived from the original (https://www.thebalance.com/japan-s-2011-earthquake-tsunami-and-nuclear-disaster-3305662) on 13 May 2019. Retrieved 8 October 2017.
- 13. "Japan Tsunami Strikes Indonesia, One Confirmed Dead" (https://web.archive.org/web/201103 15085530/http://www.thejakartaglobe.com/news/japan-tsunami-strikes-indonesia-one-confirme d-dead/428545). Jakarta Globe. 12 March 2011. Archived from the original (http://www.thejakartaglobe.com/news/japan-tsunami-strikes-indonesia-one-confirmed-dead/428545) on 15 March 2011. Retrieved 12 March 2011.
- 14. "Body found in Oregon identified as missing tsunami victim" (https://web.archive.org/web/20110 414005117/http://wireupdate.com/wires/16604/body-found-in-oregon-identified-as-missing-tsun ami-victim/). BNO News. Archived from the original (http://wireupdate.com/wires/16604/body-found-in-oregon-identified-as-missing-tsunami-victim/) on 14 April 2011. Retrieved 12 April 2011. Tsunami victim remains wash ashore near Fort Stevens (http://www.koinlocal6.com/news/local/story/Tsunami-victim-remains-wash-ashore-near-Fort/S2ii-Y--j0WNKCAEV0tzcA.cspx). Koinlocal6.com (12 March 2011). Retrieved 2 May 2011.
  - "Body of Calif. man killed by tsunami washes up" (https://www.cbsnews.com/news/body-of-calif-man-killed-by-tsunami-washes-up/). CBS News. Associated Press. 12 April 2011. Retrieved 3 July 2018.
- 15. Michael Winter (14 March 2011). "Quake shifted Japan coast about 13 feet, knocked Earth 6.5 inches off axis" (http://content.usatoday.com/communities/ondeadline/post/2011/03/quake-s hifted-japan-coast-about-13-feet-knocked-earth-65-inches-off-axis/1). USA Today. Archived (htt ps://web.archive.org/web/20110407005135/http://content.usatoday.com/communities/ondeadline/post/2011/03/quake-shifted-japan-coast-about-13-feet-knocked-earth-65-inches-off-axis/1) from the original on 7 April 2011. Retrieved 15 March 2011.
- 16. "The 2011 off the Pacific coast of Tōhoku Earthquake first report" (http://www.jma.go.jp/jma/en/News/2011\_Earthquake\_01.html). Japan Meteorological Agency. March 2011. Archived (https://web.archive.org/web/20110316002505/http://www.jma.go.jp/jma/en/News/2011\_Earthquake\_01.html) from the original on 16 March 2011. Retrieved 15 March 2011.
- 17. Abstract of the 191th [sic!] meeting of CCEP (http://cais.gsi.go.jp/YOCHIREN/activity/191/191. e.html) website of the Japanese Coordinating Committee for Earthquake Prediction
- 18. "NHKニュース 東北関東大震災(動画)" (https://web.archive.org/web/20110314050256/http://ww

- w3.nhk.or.jp/news/jishin0311/). .nhk.or.jp. Archived from the original (http://www3.nhk.or.jp/news/jishin0311/) on 14 March 2011. Retrieved 15 March 2011.
- 19. "仙台放送局 東北関東大震災" (https://web.archive.org/web/20110314050331/http://www3.nhk.or.jp/saigai/jishin/sendai/4133\_1.html). .nhk.or.jp. Archived from the original (http://www3.nhk.or.jp/saigai/jishin/sendai/4133\_1.html) on 14 March 2011. Retrieved 15 March 2011.
- 20. "東日本大震災 一般社団法人 共同通信社 ニュース特集" (https://web.archive.org/web/201104 07005014/http://www.kyodonews.jp/feature/news04/). Kyodo News. Archived from the original (http://www.kyodonews.jp/feature/news04/) on 7 April 2011. Retrieved 17 March 2011.
- 21. 【東京】. "東京新聞:収まらぬ余震 ...不安 東北・関東大地震:東京(TOKYO Web)" (https://web.a rchive.org/web/20110317002516/http://www.tokyo-np.co.jp/article/tokyo/20110312/CK2011031 202000013.html). Tokyo-np.co.jp. Archived from the original (http://www.tokyo-np.co.jp/article/tokyo/20110312/CK2011031202000013.html) on 17 March 2011. Retrieved 17 March 2011.
- 22. 【中日新聞からのお知らせ】. "中日新聞:災害義援金受け付け 東日本大震災:中日新聞からのお知らせ(CHUNICHI Web)" (https://web.archive.org/web/20110407005025/http://www.chunichi.co.jp/article/release/CK2011031202000067.html). Chunichi.co.jp. Archived from the original (http://www.chunichi.co.jp/article/release/CK2011031202000067.html) on 7 April 2011. Retrieved 17 March 2011.
- 23. "東日本巨大地震 震災掲示板: 特集: YOMIURI ONLINE(読売新聞)" (http://www.yomiuri.co.jp/feature/eq2011/). Yomiuri Shimbun. Japan. Archived (https://web.archive.org/web/201104070051 18/http://www.yomiuri.co.jp/feature/eq2011/) from the original on 7 April 2011. Retrieved 17 March 2011.
- 24. 東日本巨大地震:特集:日本経済新聞 (http://www.nikkei.com/news/special/top/q=9694E3E3E2E1E0E2E3E3E5E3E5E3E6E2;p=9694E3E3E2E1E0E2E3E3E5E3E1E6;o=9694E3E3E2E1E0E2E3E3E5E3E1E1) (in Japanese). Nikkei.com. 1 January 2000. Archived (https://web.archive.org/web/20110407005052/http://www.nikkei.com/news/special/top/q=9694E3E3E2E1E0E2E3E3E5E3E5E3E6;o=9694E3E3E2E1E0E2E3E3E5E3E1E1) from the original on 7 April 2011. Retrieved 17 March 2011.
- 25. "【地震】東日本巨大地震を激甚災害指定 政府" (https://web.archive.org/web/20110317002505/http://news.tv-asahi.co.jp/ann/news/web/html/210313015.html). News.tv-asahi.co.jp. Archived from the original (http://news.tv-asahi.co.jp/ann/news/web/html/210313015.html) on 17 March 2011. Retrieved 17 March 2011.
- 26. "東日本大地震 緊急募金受け付け中" (https://web.archive.org/web/20110331005147/https://cr.nt v.co.jp/24htv/charity/). Cr.ntv.co.jp. Archived from the original (https://cr.ntv.co.jp/24htv/charity/) on 31 March 2011. Retrieved 17 March 2011.
- 27. "番組表 Tokyo FM 80.0 MHz 80.Love FM Radio Station" (http://www.tfm.co.jp/timetable/?da te=20110314). Tfm.co.jp. Archived (https://web.archive.org/web/20110407005135/http://www.tfm.co.jp/timetable/?date=20110314) from the original on 7 April 2011. Retrieved 17 March 2011.
- 28. "「報道特番~東日本大地震~」 2011年3月14日(月)放送内容" (http://kakaku.com/tv/channel= 10/programID=4196/episodeID=472647/). Kakaku.com. Archived (https://web.archive.org/web/20110317002459/http://kakaku.com/tv/channel%3D10/programID%3D4196/episodeID%3D472647/) from the original on 17 March 2011. Retrieved 17 March 2011.
- 29. <u>USGS Updates Magnitude of Japan's 2011 Tōhoku Earthquake to 9.03 (https://www.usgs.gov/newsroom/article.asp?ID=2727&from=rss\_home) website of the United States Geological Survey</u>
- 30 Pletcher Kenneth Rafferty John P (4 March 2019) "Japan earthquake and tsunami of 2011.

- Facts & Death Toll" (https://www.britannica.com/event/Japan-earthquake-and-tsunami-of-2011). Encyclopædia Britannica. Retrieved 12 March 2019.
- 31. "3.11の映像INhk災害アーカイブス" (https://web.archive.org/web/20221125045643/http://www 9.nhk.or.jp/archives/311shogen/summary/area/) [3.11 footagelNhk Disaster Archives]. Archived from the original (https://www9.nhk.or.jp/archives/311shogen/summary/area/) on 25 November 2022. Retrieved 15 June 2021.
- 32. "3.11復興特集~復興の今、そしてこれから~" (https://www.kantei.go.jp/jp/headline/3\_11\_2013 fukko.html). kantei.go.jp (in Japanese). Archived (https://web.archive.org/web/2013031004194 9/http://www.kantei.go.jp:80/jp/headline/3\_11\_2013fukko.html) from the original on 10 March 2013. Retrieved 15 September 2021.
- 33. "3.11" (https://www.japantimes.co.jp/tag/3-11/). 18 August 2023.
- 34. "New USGS number puts Japan quake at fourth largest" (https://www.cbsnews.com/stories/201 1/03/14/501364/main20043126.shtml). CBS News. Associated Press. 14 March 2011. Archived (https://web.archive.org/web/20110407005051/http://www.cbsnews.com/stories/2011/03/14/501 364/main20043126.shtml) from the original on 7 April 2011. Retrieved 15 March 2011.
- 35. Branigan, Tania (13 March 2011). "Tsunami, earthquake, nuclear crisis now Japan faces power cuts" (https://www.theguardian.com/world/2011/mar/13/japan-tsunami-earthquake-power-cuts). The Guardian. London. Archived (https://web.archive.org/web/20220611003207/http://www.guardian.co.uk/world/2011/mar/13/japan-tsunami-earthquake-power-cuts/print) from the original on 11 June 2022. Retrieved 15 March 2011.
- 36. "Japan quake seventh largest in recorded history" (https://web.archive.org/web/20110331005 015/http://www.3news.co.nz/Japan-quake---7th-largest-in-recorded-history/tabid/417/articleID/2 01998/Default.aspx). 11 March 2011. Archived from the original (http://www.3news.co.nz/Japan-quake---7th-largest-in-recorded-history/tabid/417/articleID/201998/Default.aspx) on 31 March 2011. Retrieved 11 March 2011.
- 37. "March 11th tsunami a record 40.5 metres high NHK" (https://web.archive.org/web/2011072801 3451/http://www3.nhk.or.jp/daily/english/13\_04.html). .nhk.or.jp. 13 August 2011. Archived from the original (http://www3.nhk.or.jp/daily/english/13\_04.html) on 28 July 2011. Retrieved 7 September 2011.
- 38. Yomiuri Shimbun evening edition 2-11-04-15 page 15, nearby Aneyoshi fishery port (姉吉漁港) (Google map E39 31 57.8, N 142 3 7.6) 2011-04-15, 大震災の津波、宮古で38.9 m...明治三陸上回る (http://www.yomiuri.co.jp/science/news/20110415-OYT1T00389.htm) by okayasu Akio (岡安章夫) Archived (https://web.archive.org/web/20110418144715/http://www.yomiuri.co.jp/science/news/20110415-OYT1T00389.htm) 18 April 2011 at the Wayback Machine
- 39. Richard A. Clarke; R.P. Eddy (2017). *Warnings: Finding Cassandras to stop catastrophe*. Harper Collins. p. 77.
- 40. Roland Buerk (11 March 2011). "Japan earthquake: Tsunami hits north-east" (https://www.bbc.co.uk/news/world-asia-pacific-12709598). BBC. Archived (https://web.archive.org/web/20110312 003317/http://www.bbc.co.uk/news/world-asia-pacific-12709598) from the original on 12 March 2011. Retrieved 12 March 2011.
- 41. Heath, Chris (12 March 2012). "Graduation Day" (https://web.archive.org/web/2021031012513 4/https://www.gq.com/story/japan-tohoku-tsunami-earthquake-disaster). *GQ*. Archived from the original (https://www.gq.com/story/japan-tohoku-tsunami-earthquake-disaster) on 10 March 2021.
- 42 "連てつく被災地 雪降り積む液 一囲む焚き火" (https://web.archive.org/web/20210321090649/ht

- tp://www.asahi.com/special/10005/TKY201103160195.html) [Disaster area freezes, put up a bonfire as snow piles in at night.]. *Asahi Shimbun* (in Japanese). 16 March 2011. Archived from the original (http://www.asahi.com/special/10005/TKY201103160195.html) on 21 March 2021.
- 43. "平成23年(2011年)東北地方太平洋沖地震(東日本大震災)について(第161報)(令和3年3月9日)" (h ttps://web.archive.org/web/20210309040708/https://www.fdma.go.jp/disaster/higashinihon/items/161.pdf) [Press release no. 161 of the 2011 Tohuku earthquake] (PDF). 総務省消防庁災害対策本部 [Fire and Disaster Management Agency]. Archived from the original (https://www.fdma.go.jp/disaster/higashinihon/items/161.pdf) (PDF) on 9 March 2021. Retrieved 10 March 2021.
- 44. "過去の気象データ検索 > 石巻 2011年3月11日(10分ごとの値)" (https://archive.today/20210412 051413/https://www.data.jma.go.jp/obd/stats/etrn/view/10min\_s1.php?prec\_no=34&block\_no=4 7592&year=2011&month=3&day=11&view=) [Past meteorological data search: Ishinomaki, 11 March 2011, per 10-minute interval]. *Japan Meteorological Agency*. Archived from the original (https://www.data.jma.go.jp/obd/stats/etrn/view/10min\_s1.php?prec\_no=34&block\_no=47592&year=2011&month=3&day=11&view=) on 12 April 2021. Retrieved 12 April 2021.
- 45. "平成23年(2011年)東北地方太平洋沖地震(東日本大震災)について(第162報)(令和4年3月8日)" (https://web.archive.org/web/20220827123449/https://www.fdma.go.jp/disaster/higashinihon/items/162.pdf) [Press release no. 162 of the 2011 Tohuku earthquake] (PDF). 総務省消防庁災害対策本部 [Fire and Disaster Management Agency]. Archived from the original (https://www.fdma.go.jp/disaster/higashinihon/items/162.pdf) (PDF) on 27 August 2022. Retrieved 23 September 2022. Page 31 of the PDF file.
- 46. "平成23年(2011年)東北地方太平洋沖地震(東日本大震災)について(第162報)(令和4年3月8日)" (https://web.archive.org/web/20220827123449/https://www.fdma.go.jp/disaster/higas hinihon/items/162.pdf) [Press release no. 162 of the 2011 Tohuku earthquake] (PDF). 総務省消防庁災害対策本部 [Fire and Disaster Management Agency]. Archived from the original (https://www.fdma.go.jp/disaster/higashinihon/items/161.pdf) (PDF) on 27 August 2022. Retrieved 23 September 2022. Page 31 of the PDF file.
- 47. "平成23年(2011年)東北地方太平洋沖地震(東日本大震災)について(第162報)(令和4年3月8日)" (https://web.archive.org/web/20220827123449/https://www.fdma.go.jp/disaster/higas hinihon/items/162.pdf) [Press release no. 162 of the 2011 Tohuku earthquake] (PDF). 総務省消防庁災害対策本部 [Fire and Disaster Management Agency]. Archived from the original (https://www.fdma.go.jp/disaster/higashinihon/items/161.pdf) (PDF) on 27 August 2022. Retrieved 23 September 2022. Page 31 of the PDF file.
- 48. "4th Anniversary today". Kobe Shinbun. 11 March 2015. p. 1.
- 49. "Japan: 3 Nuclear Reactors Melted Down News Story KTVZ Bend" (https://web.archive.org/web/20110728014644/http://www.ktvz.com/news/28143212/detail.html). Ktvz.com. 6 June 2011. Archived from the original (http://www.ktvz.com/news/28143212/detail.html) on 28 July 2011. Retrieved 7 September 2011.
- 50. "3 nuclear reactors melted down after quake, Japan confirms" (http://www.cnn.com/2011/WOR LD/asiapcf/06/06/japan.nuclear.meltdown/index.html). CNN. 7 June 2011. Archived (https://web.archive.org/web/20120725071232/http://www.cnn.com/2011/WORLD/asiapcf/06/06/japan.nuclear.meltdown/index.html) from the original on 25 July 2012. Retrieved 6 June 2011.
- 51. Molly Hennessy-Fiske (13 March 2011). "Japan earthquake: Insurance cost for quake alone pegged at \$35 billion, AIR says" (https://latimes.com/news/nationworld/world/la-fgw-japan-quak e-insurance-20110314,0,866931.story). Los Angeles Times. Archived (https://web.archive.org/web/20110316002506/http://www.latimes.com/news/nationworld/world/la-fgw-japan-quake-insu

- rance-20110314,0,866931.story) from the original on 16 March 2011. Hetrieved 13 March 2011.
- 52. Taiga Uranaka; Kwon Ki-Joon (14 March 2011). "New explosion shakes stricken Japanese nuclear plant" (https://news.yahoo.com/s/nm/20110314/wl\_nm/us\_japan\_quake). Reuters.

  Archived (https://web.archive.org/web/20110317002638/http://news.yahoo.com/s/nm/20110314/wl\_nm/us\_japan\_quake/print) from the original on 17 March 2011. Retrieved 15 March 2011.
- 53. Daniell, James; Vervaeck, Armand; Wenzel, Friedemann (2011). A timeline of the Socioeconomic effects of the 2011 Tohoku Earthquake with emphasis on the development of a new
  worldwide rapid earthquake loss estimation procedure (https://aees.org.au/wp-content/uploads/
  2013/11/14-DANIELL-James-Atimeline.pdf) (PDF). Australian Earthquake Engineering Society
  2011 Conference.
- 54. Ferris, Elizabeth; Solís, Mireya (11 March 2013). "Earthquake, Tsunami, Meltdown The Triple Disaster's Impact on Japan, Impact on the World" (https://www.brookings.edu/articles/earthquake-tsunami-meltdown-the-triple-disasters-impact-on-japan-impact-on-the-world/). Brookings.

  Retrieved 9 May 2024.
- 55. Carvalho, Vasco M; Nirei, Makoto; Saito, Yukiko U; Tahbaz-Salehi, Alireza (10 December 2020). "Supply Chain Disruptions: Evidence from the Great East Japan Earthquake\*" (https://doi.org/10.1093%2Fqje%2Fqjaa044). The Quarterly Journal of Economics. 136 (2): 1255–1321. doi:10.1093/qje/qjaa044 (https://doi.org/10.1093%2Fqje%2Fqjaa044). ISSN 0033-5533 (https://www.worldcat.org/issn/0033-5533).
- 56. Japan earthquake and tsunami: what happened and whylWorld news (https://www.theguardian.com/world/2011/mar/11/japan-earthquake-tsunami-questions-answers). *The Guardian*. Retrieved 3 April 2011. Archived (https://web.archive.org/web/20110314184000/http://www.guardian.co.uk/world/2011/mar/11/japan-earthquake-tsunami-questions-answers) 14 March 2011 at the Wayback Machine
- 57. Boadle, Anthony (11 March 2011). "UPDATE 3-USGS upgrades Japan quake to 8.9 magnitude" (https://www.reuters.com/article/japan-quake-usgs-idUSN1120429420110311). Reuters. Archived (https://web.archive.org/web/20110407005059/http://www.reuters.com/article/2011/03/11/japan-quake-usgs-idUSN1120429420110311) from the original on 7 April 2011. Retrieved 18 March 2011.
- 58. Reilly, Michael (11 March 2011). "Japan's quake updated to magnitude 9.0" (https://web.archive.org/web/20110401141938/http://www.newscientist.com/blogs/shortsharpscience/2011/03/powerful-japan-quake-sparks-ts.html). New Scientist (Short Sharp Science ed.). Archived from the original (https://www.newscientist.com/blogs/shortsharpscience/2011/03/powerful-japan-quake-sparks-ts.html) on 1 April 2011.
- 59. "USGS Updates Magnitude of Japan's 2011 Tōhoku Earthquake to 9.0" (https://www.usgs.gov/newsroom/article.asp?ID=2727). United States Geological Survey (USGS). 14 March 2011. Archived (https://web.archive.org/web/20110318010707/http://www.usgs.gov/newsroom/article.asp?ID=2727) from the original on 18 March 2011. Retrieved 18 March 2011.
- 60. Itaba, Satoshi (31 July 2018). "Rapid estimation of the moment magnitude of the 2011 Tohoku-Oki earthquake (Mw 9.0) from static strain changes" (https://doi.org/10.1186%2Fs40623-018-0894-5). Earth, Planets and Space. 70 (1): 124. doi:10.1186/s40623-018-0894-5 (https://doi.org/10.1186%2Fs40623-018-0894-5). ISSN 1880-5981 (https://www.worldcat.org/issn/1880-5981).
- 61. Hirose, Fuyuki; Maeda, Kenji; Yoshida, Yasuhiro (1 December 2019). "Maximum magnitude of subduction earthquakes along the Japan-Kuril-Kamchatka trench estimated from seismic moment conservation" (https://academic.oup.com/gji/article/219/3/1590/5553983). *Geophysical Journal International* 219 (3): 1590–1612. doi:10.1093/gii/ggz381 (https://doi.org/10.1093%2Fg

- ji%2Fggz381). ISSN 0956-540X (https://www.worldcat.org/issn/0956-540X).
- 62. Lovett, Richard A. (14 March 2011). "Japan Earthquake Not the 'Big One'?" (https://web.archive.org/web/20110316002506/http://news.nationalgeographic.com/news/2011/03/110315-japan-earthquake-tsunami-big-one-science/). *National Geographic News*. Archived from the original (http://news.nationalgeographic.com/news/2011/03/110315-japan-earthquake-tsunami-big-one-science/) on 16 March 2011. Retrieved 15 March 2011.
- 63. "地震情報 2011年3月10日 15時6分 日本気象協会 tenki.jp" (https://www.webcitation.org/5y2 MROEAe?url=http://tenki.jp/earthquake/detail-3612.html). Archived from the original (http://tenki.jp/earthquake/detail-3612.html) on 18 April 2011. Retrieved 11 March 2011."地震情報 2011年3月11日 15時15分 日本気象協会 tenki.jp" (https://www.webcitation.org/5y2MROEAe?url=http://tenki.jp/earthquake/detail-3612.html). Archived from the original (http://tenki.jp/earthquake/detail-3616.html) on 18 April 2011. Retrieved 11 March 2011.
- 64. "Earthquake Information" (http://www.jma.go.jp/en/quake/quake\_singendo\_index.html). Japan Meteorological Agency. Archived (https://web.archive.org/web/20110324003148/http://www.jma.go.jp/en/quake/quake\_singendo\_index.html) from the original on 24 March 2011. Retrieved 11 March 2011.
- 65. "Earthquake strikes near Japan's Fukushima nuclear plant; no reports of damage" (https://web.archive.org/web/20131025232609/http://www.thestar.com/news/world/2013/10/25/earthquake\_strikes\_near\_fukushima\_region\_of\_japan.html). *The Star.* Toronto. Associated Press. 25 October 2013. Archived from the original (https://www.thestar.com/news/world/2013/10/25/earthquake\_strikes\_near\_fukushima\_region\_of\_japan.html) on 25 October 2013. Retrieved 25 October 2013. "A 7.3-magnitude earthquake struck early Saturday morning off Japan's east coast [...] Japan's meteorological agency said the quake was an aftershock of the magnitude-9.0 earthquake and tsunami that struck the same area in 2011."
- 66. Marcia McNutt (12 March 2011). Energy from quake: if harnessed, could power L.A. for a year ( https://www.youtube.com/watch?v=\_C7KKwlMapw). CBS News via YouTube (Google). Archived (https://web.archive.org/web/20110407005304/http://www.youtube.com/watch?v=\_C7 KKwlMapw) from the original on 7 April 2011. Retrieved 13 March 2011.
- 67. "Quake shifted Japan by over two metres" (http://www.dw-world.de/dw/article/0,,14909967,00.h tml). Deutsche Welle. 14 March 2011. Archived (https://web.archive.org/web/20110315181343/http://www.dw-world.de/dw/article/0,,14909967,00.html) from the original on 15 March 2011.

  Retrieved 14 March 2011.
- 68. Chang, Kenneth (13 March 2011). "Quake Moves Japan Closer to U.S. and Alters Earth's Spin" (https://www.nytimes.com/2011/03/14/world/asia/14seismic.html). The New York Times.

  Archived (https://web.archive.org/web/20110316002603/http://www.nytimes.com/2011/03/14/world/asia/14seismic.html) from the original on 16 March 2011. Retrieved 14 March 2011.
- 69. Chai, Carmen (11 March 2011). "Japan's quake shifts earth's axis by 25 centimetres" (https://montrealgazette.com/news/Japan+quake+shifts+earth+axis+centimetres/4426356/story.html).

  Montreal Gazette. Montreal: Postmedia News. Archived (https://web.archive.org/web/20110314015814/http://www.montrealgazette.com/news/Japan+quake+shifts+earth+axis+centimetres/4426356/story.html) from the original on 14 March 2011. Retrieved 13 March 2011.
- 70. "大地震で一日が短縮、軸の振動も変化" (https://web.archive.org/web/20130513233043/http://www.nationalgeographic.co.jp/news/news\_article.php?file\_id=20110317002&expand&source=gnews). National Geographic (in Japanese). 17 March 2011. Archived from the original (http://www.nationalgeographic.co.jp/news/news\_article.php?file\_id=20110317002&expand&source=gne

- ws) on 13 May 2013. Hetrieved 19 March 2011.
- 71. "GOCE: The First Seismometer in Orbit" (http://www.esa.int/Our\_Activities/Observing\_the\_Eart h/GOCE/GOCE\_the\_first\_seismometer\_in\_orbit). 8 March 2013. Retrieved 21 August 2016.
- 72. 未来を考える力を 気仙沼復興レポート® 地盤の沈下と隆起 (http://imakawa.net/wp/wp-content/uploads/9f13afd3f43e4db8a55e43ae8294c9fe.pdf) 11 June 2016 今川 悟
- 73. "震災で沈下の地盤が隆起、高すぎる岸壁に漁師困惑" (https://archive.today/20141011180532/http://headlines.yahoo.co.jp/videonews/jnn?a=20141011-00000027-jnn-soci). TBS Newsi. 11 October 2014. Archived from the original (http://headlines.yahoo.co.jp/videonews/jnn?a=20141011-00000027-jnn-soci) on 11 October 2014. Retrieved 2 November 2017.
- 74. 地盤が隆起 漁業者困惑 最大40センチ、積み荷に影響 三陸沿岸で地殻変動か (https://www.nikkei.com/article/DGKKASDG20HAE\_Y5A300C1CR8000/) Nikkei 9 March 2015
- 75. 東北沿岸、地震で沈んだ地盤が謎の隆起 マントル影響か (https://www.nikkei.com/article/DGXL ZO13400150W7A220C1TJM000/) Nikkei 27 February 2017
- 76. Sawai, Yuki; Namegaya, Yuichi (9 November 2012). "Challenges of anticipating the 2011 Tohoku earthquake and tsunami using coastal geology" (https://www.researchgate.net/publication/258647207). Geophysical Research Letters. 39 (21): L21309.

  Bibcode:2012GeoRL..3921309S (https://ui.adsabs.harvard.edu/abs/2012GeoRL..3921309S). doi:10.1029/2012GL053692 (https://doi.org/10.1029%2F2012GL053692).
- 77. Goto, Kazuhisa; Chagué-Goff, Catherine (29 August 2012). "The future of tsunami research following the 2011 Tōhoku-oki event" (https://web.archive.org/web/20150528095244/http://home.hisf.no/steinbo/Marine%20geohazards/Goto\_Sedimentary%20Geology\_Tohoku\_Tsunami\_2012.pdf) (PDF). Sedimentary Geology. 282: 1–13. Bibcode:2012SedG..282....1G (https://ui.adsabs.harvard.edu/abs/2012SedG..282....1G). doi:10.1016/j.sedgeo.2012.08.003 (https://doi.org/10.1016%2Fj.sedgeo.2012.08.003). Archived from the original (http://home.hisf.no/steinbo/Marine%20geohazards/Goto\_Sedimentary%20Geology\_Tohoku\_Tsunami\_2012.pdf) (PDF) on 28 May 2015.
- 78. Minoura, K.; Imamura F.; Sugawara D.; Kono Y.; Iwashita T. (2001). "The 869 Jōgan tsunami deposit and recurrence interval of large-scale tsunami on the Pacific coast of northeast Japan" (http://www.jsnds.org/contents/jnds/23\_2\_3.pdf) (PDF). *Journal of Natural Disaster Science*. 23 (2): 83–88.
- 79. Satake, K.; Sawai, Y.; Shishikura, M.; Okamura, Y.; Namegaya, Y.; Yamaki, S. (2007). "Tsunami source of the unusual AD 869 earthquake off Miyagi, Japan, inferred from tsunami deposits and numerical simulation of inundation". *American Geophysical Union, Fall Meeting 2007, Abstract #T31G-03.* 31: T31G-03. Bibcode: 2007AGUFM.T31G..03S (https://ui.adsabs.harvard.edu/abs/2007AGUFM.T31G..03S).
- 80. Ian Sample (11 March 2011). "newspaper: Japan earthquake and tsunami: what happened and why" (https://www.theguardian.com/world/2011/mar/11/japan-earthquake-tsunami-questions-answers). The Guardian. London. Archived (https://web.archive.org/web/20110314184000/http://www.guardian.co.uk/world/2011/mar/11/japan-earthquake-tsunami-questions-answers) from the original on 14 March 2011. Retrieved 14 March 2011.
- 81. Maugh, Thomas H (11 March 2011). "Size of Japan's quake surprises seismologists" (https://latimes.com/news/nationworld/nation/la-sci-japan-earthquake-20110310,0,7154967.story). Los Angeles Times. Archived (https://web.archive.org/web/20110407005107/http://www.latimes.com/news/nationworld/nation/la-sci-japan-earthquake-20110310,0,7154967.story) from the original on 7 April 2011. Retrieved 11 March 2011.

- 82. "地震調査委 想定外の連動地震 NHKニュース" (https://web.archive.org/web/20110314055731/http://www3.nhk.or.jp/news/html/20110312/t10014615121000.html). .nhk.or.jp. Archived from the original (http://www3.nhk.or.jp/news/html/20110312/t10014615121000.html) on 14 March 2011. Retrieved 12 March 2011.
- 83. "時事ドットコム: M8. 8、死者300人超=行方不明540人以上-大津波10m・宮城で震度7" (http://www.jiji.com/jc/c?g=soc&k=2011031100807&j1). Jiji.com. Archived (https://web.archive.org/web/20131213161307/http://www.jiji.com/jc/c?g=soc&k=2011031100807&j1) from the original on 13 December 2013. Retrieved 12 March 2011.
- 84. "気象庁"マグニチュードは9. 0" NHKニュース" (https://web.archive.org/web/20110314050256/http://www3.nhk.or.jp/news/jishin0311/). .nhk.or.jp. Archived from the original (http://www3.nhk.or.jp/news/jishin0311/) on 14 March 2011. Retrieved 13 March 2011.
- 85. "asahi.com(朝日新聞社): 地殻破壊3連鎖、計6分 専門家、余震拡大に警鐘 東日本大震災" (htt p://www.asahi.com/special/10005/TKY201103130302.html). *Asahi Shimbun*. Japan. Archived (https://web.archive.org/web/20110407005046/http://www.asahi.com/special/10005/TKY201103130302.html) from the original on 7 April 2011. Retrieved 13 March 2011.
- 86. [1] (http://www.aob.geophys.tohoku.ac.jp/download/ronbun/EPS\_uchida2011.pdf) Archived (htt ps://web.archive.org/web/20111207195402/http://www.aob.geophys.tohoku.ac.jp/download/ronbun/EPS\_uchida2011.pdf) 7 December 2011 at the Wayback Machine
- 87. "Spatial distribution and focal mechanisms of aftershocks of the 2011 off the Pacific coast of Tōhoku Earthquake" by Y. Asano, T. Saito, Y. Ito, K. Shiomi, H. Hirose, T. Matsumoto, S. Aoi, S. Hori, and S. Sekiguchi.
- 88. Okada, Norio; Ye, Tao; Kajitani, Yoshio; Shi, Peijun; Tatano, Hirokazu (8 August 2012). "The 2011 eastern Japan great earthquake disaster: Overview and comments" (https://doi.org/10.10 07%2Fs13753-011-0004-9). International Journal of Disaster Risk Science. 2. Springer: 34–42. doi:10.1007/s13753-011-0004-9 (https://doi.org/10.1007%2Fs13753-011-0004-9). S2CID 129611625 (https://api.semanticscholar.org/CorpusID:129611625).
- 89. "USGS.gov: USGS WPhase Moment Solution" (https://web.archive.org/web/20110314185317/http://earthquake.usgs.gov/earthquakes/eqinthenews/2011/usc0001xgp/neic\_c0001xgp\_wmt.php). Earthquake.usgs.gov. Archived from the original (https://earthquake.usgs.gov/earthquake\_s/eqinthenews/2011/usc0001xgp/neic\_c0001xgp\_wmt.php) on 14 March 2011. Retrieved 13 March 2011.
- 90. Okada Yoshimitsu (25 March 2011). "Preliminary report of the 2011 off the Pacific coast of Tōhoku Earthquake" (https://web.archive.org/web/20161021164617/http://www.bosai.go.jp/e/pd f/Preliminary\_report110328.pdf) (PDF). National Research Institute for Earth Science and Disaster Prevention (NIED). Archived from the original (http://www.bosai.go.jp/e/pdf/Preliminary\_report110328.pdf) (PDF) on 21 October 2016. Retrieved 12 March 2012.
- 91. "Asian Disaster Reduction Center(ADRC)" (http://www.adrc.asia/view\_disaster\_en.php?Nation Code=392&lang=en&KEY=1497). Adrc.asia. Archived (https://web.archive.org/web/201104070 05055/http://www.adrc.asia/view\_disaster\_en.php?NationCode=392&lang=en&KEY=1497) from the original on 7 April 2011. Retrieved 17 March 2011.
- 92. "Asian Disaster Reduction Center (ADRC) Information Sharing on Disaster Reduction" (https://web.archive.org/web/20110324003226/http://www.adrc.asia/project/index.html#glide).

  Adrc.asia. Archived from the original (http://www.adrc.asia/project/index.html#glide) on 24

  March 2011. Retrieved 17 March 2011.
- 93. Erol Kalkan; Volkan Sevilgen (17 March 2011). "March 11, 2011 M9.0 Tōhoku, Japan

- Eartnquake: Preliminary results" (nttps://web.arcnive.org/web/20110324003222/nttp://nsmp.wr.usgs.gov/ekalkan/Tohoku/index.html). *United States Geological Survey*. Archived from the original (https://nsmp.wr.usgs.gov/ekalkan/Tohoku/index.html) on 24 March 2011. Retrieved 22 March 2011.
- 94. "Earthquake Information" (https://web.archive.org/web/20110324003154/http://www.jma.go.jp/en/quake/20110311150154391-111446.html). Japan Meteorological Agency. Archived from the original (http://www.jma.go.jp/en/quake/20110311150154391-111446.html) on 24 March 2011. Retrieved 11 March 2011.
- 95. "震度データベース検索" (https://www.data.jma.go.jp/svd/eqdb/data/shindo/index.html#2011031 1144618). www.data.jma.go.jp. Retrieved 18 June 2021.
- 96. Rincon, Paul (14 March 2011). "How the quake has moved Japan" (https://www.bbc.co.uk/news/science-environment-12732335). BBC News. Archived (https://web.archive.org/web/20110314175420/http://www.bbc.co.uk/news/science-environment-12732335) from the original on 14 March 2011. Retrieved 15 March 2011.
- 97. Reilly, Michael (12 March 2011). "Japan quake fault may have moved 40 metres" (https://www.newscientist.com/blogs/shortsharpscience/2011/03/giant-quake-was-small-for-its.html). New Scientist. Archived (https://web.archive.org/web/20110313062712/http://www.newscientist.com/blogs/shortsharpscience/2011/03/giant-quake-was-small-for-its.html) from the original on 13 March 2011. Retrieved 15 March 2011.
- 98. "Japan seabed shifted 24 metres after March quake" (https://www.reuters.com/article/us-japan-seabed-idUSTRE73607620110407). *Reuters.* 7 April 2011.
- 99. <u>Jiji Press</u>, "March temblor shifted seabed by 50 metres (160 ft)", <u>Japan Times</u>, 3 December 2011, p. 1.
- 100. "Earth's day length shortened by Japan earthquake" (https://web.archive.org/web/20110313182 919/http://www.cbsnews.com/stories/2011/03/13/scitech/main20042590.shtml). CBS News. 13 March 2011. Archived from the original (https://www.cbsnews.com/stories/2011/03/13/scitech/main20042590.shtml) on 13 March 2011. Retrieved 13 March 2011.
- 101. Harris, Bethan (14 March 2011). "Can an earthquake shift the Earth's axis?" (https://www.bbc.c o.uk/blogs/23degrees/2011/03/can\_an\_earthquake\_shift\_the\_ea.html). BBC News. Archived (https://web.archive.org/web/20110316002524/http://www.bbc.co.uk/blogs/23degrees/2011/03/can\_an\_earthquake\_shift\_the\_ea.html) from the original on 16 March 2011. Retrieved 15 March 2011.
- "Will Tokyo become a modern-day Pompeii?" (https://japantoday.com/category/features/kuchik omi/will-tokyo-become-a-modern-day-pompeii). Japan Today. 7 June 2022. Retrieved 27 March 2023.
- 103. "An earthquake in Japan caused large waves in Norwegian fjords" (https://phys.org/news/2013-08-earthquake-japan-large-norwegian-fjords.html). American Geophysical Union. Retrieved 16 April 2022.
- Fukue, Natsuko (30 March 2012). "Liquefaction driving away Chiba residents" (https://www.jap\_antimes.co.jp/news/2012/03/30/national/liquefaction-driving-away-chiba-residents/). The Japan Times. p. 3.
- 105. Fukue, Natsuko (8 April 2011). "Urayasu still dealing with liquefaction" (https://www.japantimes.co.jp/news/2011/04/08/national/urayasu-still-dealing-with-liquefaction/). *The Japan Times*. p. 4. Archived (https://web.archive.org/web/20110410212330/http://search.japantimes.co.jp/cgi-bin/n n20110408f3.html) from the original on 10 April 2011. Retrieved 7 April 2011.

- 106. Yomiuri Shimbun, "Liquefaction Damage Widespread", 10 April 2011.
- Bloomberg L.P., "Tokyo Disneyland's parking lot shows the risk of reclaimed land (http://search.japantimes.co.jp/cgi-bin/nn20110324n2.html)", *The Japan Times*, 24 March 2011, p. 3. Archived (https://web.archive.org/web/20110407005054/http://search.japantimes.co.jp/cgi-bin/nn20110324n2.html) 7 April 2011 at the Wayback Machine
- 108. Hennessy-Fiske, Molly (13 March 2011). "Volcano in southern Japan erupts" (https://latimes.com/news/nationworld/world/la-fgw-japan-quake-volcano-20110314,0,2486939.story). Los Angeles Times. Archived (https://archive.today/20240522080335/https://www.webcitation.org/5xAFMNiQh?url=http://www.latimes.com/news/nationworld/world/la-fgw-japan-quake-volcano-20110314,0,5490141,print.story) from the original on 22 May 2024. Retrieved 13 March 2011.
- 109. Ananthaswamy, Anil (15 March 2011). "Japan quake shifts Antarctic glacier" (https://www.newscientist.com/article/dn20245-japan-quake-shifts-antarctic-glacier.html). Archived (https://web.archive.org/web/20110316002523/http://www.newscientist.com/article/dn20245-japan-quake-shifts-antarctic-glacier.html) from the original on 16 March 2011. Retrieved 15 March 2011.
- 110. Gross, Richard (19 March 2011). "Japan Earthquake May Have Shifted Earth's Axis" (https://www.npr.org/2011/03/18/134658880/Japan-Earthquake-May-Have-Changed-Earths-Axis). NPR.
- 111. "Magnitude 7.1 Near the East Coast of Honshu, Japan" (https://web.archive.org/web/201104 09154816/http://earthquake.usgs.gov/earthquakes/recenteqsww/Quakes/usc0002ksa.php).

  Archived from the original (https://earthquake.usgs.gov/earthquakes/eqinthenews/2011/usc000 2ksa/) on 9 April 2011.
- 112. "Fresh quake triggers tsunami warning in Japan" (http://www.cnn.com/2011/WORLD/asiapcf/0 4/07/japan.quake/index.html?hpt=T1&iref=BN1). CNN. 8 April 2011. Archived (https://web.archive.org/web/20120725071234/http://www.cnn.com/2011/WORLD/asiapcf/04/07/japan.quake/index.html?hpt=T1&iref=BN1) from the original on 25 July 2012. Retrieved 7 April 2011.
- 113. "Four dead as new tremor hits Japan disaster zone" (http://www.bangkokpost.com/news/world/230989/four-dead-as-new-tremor-hits-japan-disaster-zone). Bangkok Post. 8 April 2011.

  Retrieved 8 April 2011.
- 114. Fukushima Nuclear Accident Update Log (http://www.iaea.org/newscenter/news/2011/fukushima070411.html), IAEA, 7 April 2011 Archived (https://web.archive.org/web/20110409165356/http://www.iaea.org/newscenter/news/2011/fukushima070411.html) 9 April 2011 at the Wayback Machine
- 115. NHK, "Strong aftershock kills four", 12 April 2011.
- 116. "Magnitude 6.6 Eastern Honshu, Japan" (https://web.archive.org/web/20110728014632/http://earthquake.usgs.gov/earthquakes/recenteqsww/Quakes/usc0002n9v.php).

  Earthquake.usgs.gov. Archived from the original (https://earthquake.usgs.gov/earthquakes/recenteqsww/Quakes/usc0002n9v.php) on 28 July 2011. Retrieved 7 September 2011.
- 117. "At least 6 killed in new Japan earthquake" (https://web.archive.org/web/20110602012159/htt p://articles.cnn.com/2011-04-11/world/japan.quake\_1\_fukushima-daiichi-nuclear-plant-tsunami-quake). CNN World News. 11 April 2011. Archived from the original (http://articles.cnn.com/2011-04-11/world/japan.quake\_1\_fukushima-daiichi-nuclear-plant-tsunami-quake) on 2 June 2011. Retrieved 23 April 2011.
- 118. 3県で津波観測、注意報を解除 福島沖でM7. 1: 朝日新聞デジタル (http://www.asahi.com/articles/TKY201310250777.html) (in Japanese). Asahi Broadcasting Corporation. 26 October 2013. Retrieved 15 July 2014.

- s://web.archive.org/web/20110728014636/http://earthquake.usgs.gov/earthquakes/recenteqsww/Maps/10/140\_35.php). Earthquake.usgs.gov. 2 December 2009. Archived from the original (https://earthquake.usgs.gov/earthquakes/recenteqsww/Maps/10/140\_35.php) on 28 July 2011. Retrieved 7 September 2011.
- 120. <u>"Tōhoku, Japan 2011 Tsunami" (http://www.ngdc.noaa.gov/hazard/honshu\_11mar2011.shtml)</u>. ngdc.noaa.gov. Retrieved 22 August 2013.
- 121. 気象庁|M5.0以上の余震回数 (http://www.data.jma.go.jp/svd/eqev/data/2011\_03\_11\_tohoku/aft ershock/) [Japan Meteorological AgencylNumber of aftershocks of M5.0 or higher] (in Japanese). Japan Meteorological Agency. Retrieved 4 November 2016.
- 122. Sugimoto T.; Shinozaki T.; Miyamoto Y. (2013). "Aftershocks Associated with Impaired Health Caused by the Great East Japan Disaster Among Youth Across Japan: A National Cross-Sectional Survey" (https://www.ncbi.nlm.nih.gov/pmc/articles/PMC3875891). Interactive Journal of Medical Research. 2 (2): e31. doi:10.2196/ijmr.2585 (https://doi.org/10.2196%2Fijmr. 2585). PMC 3875891 (https://www.ncbi.nlm.nih.gov/pmc/articles/PMC3875891). PMID 24362519 (https://pubmed.ncbi.nlm.nih.gov/24362519).
- 123. "M 7.1 70 km ENE of Namie, Japan" (https://earthquake.usgs.gov/earthquakes/eventpage/us 6000dher/executive). *earthquake.usgs.gov*. Retrieved 13 February 2021.
- "1st death confirmed in Feb. 13 northeastern Japan earthquake" (https://english.kyodonews.ne t/news/2021/02/27bcd1c39fd5-1st-death-confirmed-in-feb-13-northeastern-japan-earthquake.ht ml). Kyodo News. Fukushima. 25 February 2021. Retrieved 11 March 2021.
- 125. 平成23年(2011年)東北地方太平洋沖地震に伴う地盤沈下調査 (http://www.gsi.go.jp/sokuchikijun/sokuchikijun40003.html) [Land subsidence caused by 2011 Tōhoku earthquake and tsunami] (in Japanese). Geospatial Information Authority of Japan. 14 April 2011. Archived (htt ps://web.archive.org/web/20110420141212/http://www.gsi.go.jp/sokuchikijun/sokuchikijun4000 3.html) from the original on 20 April 2011. Retrieved 13 March 2012.
- 126. Values announced by Geospatial Information Authority of Japan, news report by Yomiuri Shimbun 15 April 2011 ver. 13S page 33
- 127. Alabaster, Jay (9 May 2011). "Quake Shifted Japan; Towns Now Flood at High Tide" (https://abcnews.go.com/International/wireStory?id=13559508#.T1-B58Uu15Y), Associated Press, ABC News. Retrieved 13 March 2012.
- 128. Foster, Peter. "Alert sounded a minute before the tremor struck" (https://archive.today/2011031 1211218/http://www.montrealgazette.com/news/Alert%20sounded%20minute%20before%20tre mor%20struck/4425621/story.html). The Daily Telegraph. UK. Archived from the original (https://montrealgazette.com/news/Alert+sounded+minute+before+tremor+struck/4425621/story.html) on 11 March 2011. Retrieved 11 March 2011.
- 129. Talbot, David. "80 Seconds of Warning for Tokyo" (http://www.technologyreview.com/computin g/35090/?p1=A3). MIT Technology Review. Archived (https://archive.today/20120530060625/http://www.technologyreview.com/computing/35090/?p1=A3) from the original on 30 May 2012. Retrieved 11 March 2011.
- 130. 干場充之 (2011) 経験則からのずれ ―はじめの数秒と強震動: τc, Pd, スペクトル, 簡易震源域推定方法— (http://www2.jpgu.org/meeting/2011/yokou/MIS036-P67.pdf) 日本地球惑星科学連合2011年 MIS036-P67
- I31. 緊急地震速報と観測された震度の特徴 (http://www2.jpgu.org/meeting/2011/yokou/MIS036-P66. pdf) JMA Meteorological Research Institute 日本地球惑星連合 2011年予稿集
- 120 Hoshiba Mitauvuki Ozaki Tomoski (2012) "Earthquaka Early Marning and Tounami Marning

- of JMA for the 2011 off the Pacific Coast of Tohoku Earthquake" (https://doi.org/10.4294%2Fzis in.64.155). Zisin (Journal of the Seismological Society of Japan). 2nd Series. 64 (3): 155–168. doi:10.4294/zisin.64.155 (https://doi.org/10.4294%2Fzisin.64.155).
- 133. Japan Earthquake Early Warning 3/11/2011 (w/ English subtitles) (https://www.youtube.com/watch?v=fCVI-DGE3\_M). stardust9. 20 May 2020. Archived (https://web.archive.org/web/2021120 1091321/https://www.youtube.com/watch?v=fCVI-DGE3\_M) from the original on 1 December 2021. Retrieved 22 January 2022 via YouTube.
- 134. 報道発表資料平成23年3月29日 (http://www.jma.go.jp/jma/press/1103/29a/eew\_hyouka.pdf) (PDF) (in Japanese). Japan Meteorological Agency. 2011. Retrieved 15 July 2014.
- 135. "緊急地震速報の改善について" (http://www.jma.go.jp/jma/press/1108/10a/eew\_kaizen.html) (Press release). Japan Meteorological Agency. 10 August 2011. Retrieved 10 August 2011.
- 136. NHK BS News reported 2011-04-03-02:55 JST
- 137. "Tsunami bulletin number 3" (https://web.archive.org/web/20110314183704/http://www.weather.gov/ptwc/text.php?id=pacific.2011.03.11.073000). Pacific Tsunami Warning Center/NOAA/NWS. 11 March 2011. Archived from the original (https://www.weather.gov/ptwc/text.php?id=pacific.2011.03.11.073000) on 14 March 2011. Retrieved 11 March 2011.
- "Tsunami warnings issued for at least 20 countries after quake" (http://edition.cnn.com/2011/W ORLD/asiapcf/03/11/tsunami.warning/index.html). CNN. 11 March 2011. Archived (https://web.archive.org/web/20110312101731/http://edition.cnn.com/2011/WORLD/asiapcf/03/11/tsunami.warning/index.html) from the original on 12 March 2011. Retrieved 11 March 2011.
- "PTWC warnings complete list" (https://archive.today/20120530060546/http://www.weather.gov/ptwc/text.php?id=pacific.2011.03.11.103059). Archived from the original (https://www.weather.gov/ptwc/text.php?id=pacific.2011.03.11.103059) on 30 May 2012. Retrieved 11 March 2011.
- "Distance between Dichato, Chile and Sendai, Japan is 17228 km" (http://www.mapcrow.info/cgi-bin/cities\_distance\_airpt2.cgi?city3=-1303908%2CD&city4=-367975%2CS). Mapcrow.info. 23 October 2007. Archived (https://web.archive.org/web/20110316002507/http://www.mapcrow.info/cgi-bin/cities\_distance\_airpt2.cgi?city3=-1303908%2CD&city4=-367975%2CS) from the original on 16 March 2011. Retrieved 15 March 2011.
- 141. Attwood, James (12 March 2011). "Chile Lifts Tsunami Alerts After Japan Quake Spawns Waves" (https://www.bloomberg.com/news/2011-03-12/chile-maintains-tsunami-warning-no-major-damage-reported-1-.html). Bloomberg. Archived (https://web.archive.org/web/20110312162618/http://www.bloomberg.com/news/2011-03-12/chile-maintains-tsunami-warning-no-major-damage-reported-1-.html) from the original on 12 March 2011. Retrieved 15 March 2011.
- "Chilean site: (Tsunami) waves penetrated 70–100 m in different parts of the country" (https://w eb.archive.org/web/20110317002503/http://www.publimetro.cl/nota/mundo/marejadas-ingresar on-entre-70-y-100-metros-en-varias-zonas-del-pais/xIQkcl!9ReTs79Sw66U/). Publimetro.cl. Archived from the original (http://www.publimetro.cl/nota/mundo/marejadas-ingresaron-entre-70-y-100-metros-en-varias-zonas-del-pais/xIQkcl!9ReTs79Sw66U/) on 17 March 2011. Retrieved 17 March 2011.
- "Tsunami Warning / Advisory and Tsunami Information" (https://web.archive.org/web/20110316 002507/http://www.seisvol.kishou.go.jp/eq/eng/fig/tsunamiinfo.html). Archived from the original (http://www.seisvol.kishou.go.jp/eq/eng/fig/tsunamiinfo.html) on 16 March 2011. Retrieved 18 April 2011.
- 144. "Tsunami Information (Estimated Tsunami arrival time and Height)" (http://www.jma.go.jp/en/tsu

- 110414005043/http://www.jma.go.jp/en/tsunami/info\_04\_20110311145026.html) from the original on 14 April 2011.
- | 145. 津波による浸水範囲の面積(概略値)について(第5報) (http://www.gsi.go.jp/common/000059939. pdf) (PDF) (in Japanese). Geospatial Information Authority in Japan(国土地理院). 18 April 2011. Archived (https://web.archive.org/web/20110623011856/http://www.gsi.go.jp/common/00 0059939.pdf) (PDF) from the original on 23 June 2011. Retrieved 20 June 2011.
- 146. One estimate of 10–15 minutes came from German seismologist Rainer Kind of the GFZ German Research Center for Geosciences in Potsdam, as interviewed in Japan's tsunami victims only had 15 minutes warning (http://www.dw-world.de/dw/article/0,,14904863,00.html), Deutsche Welle, 12 March 2011. Retrieved 13 March 2011. Archived (https://web.archive.org/web/20110407005054/http://www.dw-world.de/dw/article/0,,14904863,00.html) 7 April 2011 at the Wayback Machine
- 147. Another estimate of 15–30 minutes came from Vasily V. Titov, director of the National Oceanic and Atmospheric Administration's Center for Tsunami Research, as reported in Japan tsunami: Toll could rise to more than 1,300 (http://www.ndtv.com/article/world/tsunami-hit-japan-struggle s-to-reach-survivors-hundreds-dead-91156), NDTV-hosted copy of an article by Martin Fackler, The New York Times, 12 March 2011. Retrieved 13 March 2011. Archived (https://web.archive.org/web/20110407005057/http://www.ndtv.com/article/world/tsunami-hit-japan-struggles-to-reach-survivors-hundreds-dead-91156) 7 April 2011 at the Wayback Machine
- "News: Tsunami rolls through Pacific, Sendai Airport under water, Tokyo Narita closed, Pacific region airports endangered" (http://avherald.com/h?article=43928907&opt=0). Avherald.com. 6 July 2001. Retrieved 11 March 2011.
- "10-meter tsunami observed in area near Sendai in Miyagi Pref" (https://web.archive.org/web/2 0111026194858/http://www.japantimes.co.jp/text/nn20110311x4.html). *The Japan Times Online*. Kyodo News. 11 March 2011. Archived from the original (http://www.japantimes.co.jp/text/nn20110311x4.html) on 26 October 2011. Retrieved 12 March 2012.
- 150. "World English" (https://web.archive.org/web/20110330155724/http://www3.nhk.or.jp/nhkworld/r O/high.asx). NHK. 12 March 2011. Archived from the original (http://www3.nhk.or.jp/nhkworld/r O/high.asx) on 30 March 2011. Retrieved 12 March 2011.
- 151. "Japan 8.9-magnitude earthquake sparks massive tsunami" (http://www.heraldsun.com.au/new s/japan-on-tsunami-alert-after-another-quake/story-e6frf7jo-1226019884379). Herald Sun. Australia. Associated Press. Archived (https://wayback.archive-it.org/all/20110316002517/htt p://www.heraldsun.com.au/news/special-reports/japan-on-tsunami-alert-after-another-quake/st ory-fn7zkbgs-1226019884379) from the original on 16 March 2011. Retrieved 11 March 2011.
- 152. NHK News, ~16:00 JST.
- 153. "Earthquake", The Japan Times, 19 March 2011, p. 16.
- Kyodo News, "Tsunami hit more than 100 designated evacuation sites (http://search.japantimes.co.jp/cgi-bin/nn20110414a4.html)", *The Japan Times*, 14 April 2011, p. 1. Archived (https://web.archive.org/web/20110414005103/http://search.japantimes.co.jp/cgi-bin/nn20110414a4.html)

  14 April 2011 at the Wayback Machine
- 155. "9,500 unaccounted for in Miyagi's Minamisanriku: local gov't" (http://english.kyodonews.jp/news/2011/03/77165.html). Kyodo News. Archived (https://web.archive.org/web/20110313081758/http://english.kyodonews.jp/news/2011/03/77165.html) from the original on 13 March 2011.

  Retrieved 13 March 2011.
- IEC IV. ada Navia 110 000 mara addad ta daath tall in Mirraei /http://aaarah ianaatimaa aa in/aai hin/

- n20110315a2.html)", *The Japan Times*, 15 March 2011, p. 1. Archived (https://web.archive.org/web/20110316002507/http://search.japantimes.co.jp/cgi-bin/nn20110315a2.html) 16 March 2011 at the Wayback Machine
- 157. "Giant wall protected Japanese village from tsunami" (https://www.ctvnews.ca/giant-wall-protec ted-japanese-village-from-tsunami-1.643703). CTVNews. 13 May 2011. Retrieved 1 January 2024.
- 158. Watts, Jonathan, "Quake survivors search for hope and shelter", *The Japan Times*, 26 March 2011, p. 13.
- | 「津波、最大想定に対処…防災会議・中間報告骨子" (https://archive.today/20130501062216/http://www.yomiuri.co.jp/science/news/20110619-OYT1T00584.htm). *Yomiuri Shimbun*. 20 June 2011. Archived from the original (http://www.yomiuri.co.jp/science/news/20110619-OYT1T0058 4.htm) on 1 May 2013. Retrieved 11 August 2011.
- 160. "東北地方太平洋沖地震を教訓とした地震・津波対策に関する専門調査会中間とりまとめ" (http://www.bousai.go.jp/kaigirep/chousakai/tohokukyokun/pdf/tyuukan.pdf) (PDF). 中央防災会議「東北地方太平洋沖地震を教訓とした地震・津波対策に関する専門調査会」. 26 June 2011. Retrieved 11 August 2011.
- 161. Tritten, Travis, J., and T. D. Flack, "U.S. rescue teams find devastation in northern city of Ofunato (http://www.stripes.com/news/pacific/earthquake-disaster-in-japan/u-s-rescue-teams-find-devastation-in-northern-city-of-ofunato-1.137784)", Stars and Stripes (newspaper), 15 March 2011. Retrieved 16 March 2011. Archived (https://web.archive.org/web/2011031700245 9/http://www.stripes.com/news/pacific/earthquake-disaster-in-japan/u-s-rescue-teams-find-devastation-in-northern-city-of-ofunato-1.137784) 17 March 2011 at the Wayback Machine
- "Whole towns gone-no cars or people seen" (http://www.yomiuri.co.jp/dy/national/T1103120047 89.htm). Yomiuri Shimbun. Archived (https://web.archive.org/web/20110407005059/http://www.yomiuri.co.jp/dy/national/T110312004789.htm) from the original on 7 April 2011. Retrieved 13 March 2011.
- "Honderden doden in Japanse kuststad (Hundreds dead in Japanese coastal town)" (in Dutch) (http://www.rtl.nl/(/actueel/rtlnieuws/buitenland/)/components/actueel/rtlnieuws/2011/03\_maart/12/buitenland/honderden-doden-in-japanse-kuststad.xml). www.rtlnieuws.nl. Retrieved 12 March 2011. Archived (https://web.archive.org/web/20110407010003/http://www.rtl.nl/(/actueel/rtlnieuws/buitenland/)/components/actueel/rtlnieuws/2011/03\_maart/12/buitenland/honderden-doden-in-japanse-kuststad.xml) 7 April 2011 at the Wayback Machine
- "Japan army says 300–400 bodies found in Rikuzentakata: Report" (https://web.archive.org/web/20110407005107/http://www.nst.com.my/nst/articles/Japanarmysays300-400bodiesfoundinRikuzentakata\_Report/Article/). New Straits Times. 3 February 2011. Archived from the original (http://www.nst.com.my/nst/articles/Japanarmysays300-400bodiesfoundinRikuzentakata\_Report/Article/) on 7 April 2011. Retrieved 13 March 2011.
- Martin, Alex, "JET post best, not 'pityfest' (http://search.japantimes.co.jp/cgi-bin/nn20110407f1. html)", *The Japan Times*, 7 April 2011, p. 3. Archived (https://web.archive.org/web/2011040700 5059/http://search.japantimes.co.jp/cgi-bin/nn20110407f1.html) 7 April 2011 at the Wayback Machine
- 166. Kyodo News, "Miyagi coastal whaling port pulverized, little more than memory (http://search.japantimes.co.jp/cgi-bin/nn20110318a7.html)", *The Japan Times*, 18 March 2011, p. 3. Archived (https://web.archive.org/web/20110407005102/http://search.japantimes.co.jp/cgi-bin/nn20110318a7.html) 7 April 2011 at the Wavback Machine

- 167. Kyodo News, "Deaths, people missing set to top 1,600: Edano", *The Japan Times*, 13 March 2011.
- 168. Kyodo News, "Survivors in trauma after life-changing nightmare day", *The Japan Times*, 13 March 2011, p. 2.
- 169. Kyodo News, "Death toll may surpass 10,000 in Miyagi (http://search.japantimes.co.jp/cgi-bin/n n20110314a3.html)", *The Japan Times*, 14 March 2011, p. 1. Archived (https://web.archive.org/web/20110407005105/http://search.japantimes.co.jp/cgi-bin/nn20110314a3.html) 7 April 2011 at the Wayback Machine
- 170. Alabaster, Jay, and Todd Pitman, (Associated Press), "Hardships, suffering in earthquake zone (http://search.japantimes.co.jp/cgi-bin/nn20110315a8.html)", *The Japan Times*, 15 March 2011, p. 3. Archived (https://web.archive.org/web/20110407005110/http://search.japantimes.co.jp/cgi-bin/nn20110315a8.html) 7 April 2011 at the Wayback Machine
- I71. Gihooly, Rob, "'Nothing can prepare you to witness this' (http://search.japantimes.co.jp/cgi-bin/fl 20110320x1.html), *The Japan Times*, 20 March 2011, p. 7. Archived (https://web.archive.org/web/20110407005118/http://search.japantimes.co.jp/cgi-bin/fl20110320x1.html) 7 April 2011 at the Wayback Machine
- 172. Stuart Biggs and Aaron Sheldrick (11 March 2011). Tsunami Slams Japan After Record Earthquake, Killing Hundreds (https://www.bloomberg.com/news/2011-03-11/tokyo-buildings-shaken-by-7-9-earthquake-highest-tsunami-warning-issued.html), Bloomberg L.P.. Retrieved 12 March 2012.
- 173. "Japan disaster: 30 powerful images of the earthquake and tsunami" (https://www.telegraph.co. uk/news/picturegalleries/worldnews/8385237/Japan-disaster-30-powerful-images-of-the-earthquake-and-tsunami.html?image=4). *The Daily Telegraph*. London. 16 March 2011. Archived (https://web.archive.org/web/20110407005059/http://www.telegraph.co.uk/news/picturegalleries/worldnews/8385237/Japan-disaster-30-powerful-images-of-the-earthquake-and-tsunami.html?image=4) from the original on 7 April 2011.
- 174. Kyodo News, "Survivors on cut-off isle were ready for disaster (http://search.japantimes.co.jp/c gi-bin/nn20110319a5.html)", *The Japan Times*, 19 March 2011, p. 2. Archived (https://web.archive.org/web/20110407005123/http://search.japantimes.co.jp/cgi-bin/nn20110319a5.html) 7 April 2011 at the Wayback Machine
- 175. Fukue, Natsuko, "Tsunami came late to unprepared Chiba (http://search.japantimes.co.jp/cgi-bin/nn20110330f1.html)", *The Japan Times*, 30 March 2011, p. 2. Archived (https://web.archive.org/web/20110402040734/http://search.japantimes.co.jp/cgi-bin/nn20110330f1.html) 2 April 2011 at the Wayback Machine
- 176. "Tsunami Information Number 64 (Tsunami Observation)" (https://web.archive.org/web/201203 14053635/http://www.jma.go.jp/en/tsunami/observation\_04\_20110313180559.html). Japan Meteorological Agency. 13 March 2011. Archived from the original (http://www.jma.go.jp/en/tsunami/observation\_04\_20110313180559.html) on 14 March 2012. Retrieved 19 November 2021.
- 177. Tsunami Information Number 64 (Tsunami Observation) (http://www.jma.go.jp/en/tsunami/observation\_2\_04\_20110313180559.html), Japan Meteorological Agency, issued 18:05 JST 13 March 2011. Retrieved 14 March 2011. (Tohoku district.) Archived (https://web.archive.org/web/20110401101454/http://www.jma.go.jp/en/tsunami/observation\_2\_04\_20110313180559.html) 1 April 2011 at the Wayback Machine
- 178. Tsunami Information Number 64 (Tsunami Observation) (http://www.ima.go.ip/en/tsunami/obser

- vation\_3\_04\_20110313180559.html), Japan Meteorological Agency, issued 18:05 JST 13 March 2011. Retrieved 14 March 2011. (Kanto/Chubu district.) Archived (https://web.archive.org/web/20110324003206/http://www.jma.go.jp/en/tsunami/observation\_3\_04\_20110313180559. html) 24 March 2011 at the Wayback Machine
- "Tsunami Information Number 64(Tsunami Observations)" (http://www.jma.go.jp/en/tsunami/observation\_04\_20110313180559.html) Archived (https://web.archive.org/web/20110324003200/http://www.jma.go.jp/en/tsunami/observation\_04\_20110313180559.html) 24 March 2011 at the Wayback Machine Japan Meteorological Agency. Retrieved 12 March 2012.
- 180. 行政情報システム室 (25 March 2011). "Executive Summary of Urgent Field Survey of Earthquake and Tsunami Disasters by the 2011 off the Pacific coast of Tōhoku Earthquake" (htt ps://web.archive.org/web/20130613141024/http://www.pari.go.jp/en/files/items/3496/File/20110 325.pdf) (PDF). Yokosuka, Japan: Port and Airport Research Institute (PARI). Archived from the original (http://www.pari.go.jp/en/files/items/3496/File/20110325.pdf) (PDF) on 13 June 2013. Retrieved 12 March 2012.
- 181. "Researchers: 30-meter tsunami in Ofunato" (https://web.archive.org/web/20110405194040/http://www3.nhk.or.jp/daily/english/30\_03.html). NHK. Archived from the original (http://www3.nhk.or.jp/daily/english/30\_03.html) on 5 April 2011. Retrieved 29 March 2011.
- 182. 日本で一番大きな津波は何ですか? (http://www.jma.go.jp/jma/kishou/know/faq/faq26.html#tsunami\_8), JMA
- "38-meter-high tsunami triggered by 11 March quake: survey" (http://www.kuna.net.kw/ArticleD etails.aspx?id=2157227&language=en). Kuwait News Agency (KUNA). Kyodo News. 4 April 2011. Archived (https://web.archive.org/web/20130613141028/http://www.kuna.net.kw/ArticleD etails.aspx?id=2157227&language=en) from the original on 13 June 2013. Retrieved 13 March 2012.
- | 宮古市田老小堀内漁港での津波遡上高 (https://web.archive.org/web/20110407005102/http://outreach.eri.u-tokyo.ac.jp/eqvolc/201103\_tohoku/#koboriuchi) [Tsunami run up height at Miyako city, Taro Koborinai fishing port] (in Japanese). Earthquake Research Institute, University of Tokyo. 3 April 2011. Archived from the original (http://outreach.eri.u-tokyo.ac.jp/eqvolc/201103\_tohoku/#koboriuchi) on 7 April 2011. Retrieved 4 April 2011.
- 185. Yoshida, Reiji, "869 Tohoku tsunami parallels stun (http://www.japantimes.co.jp/text/nn2012031 1a1.html)", *The Japan Times*, 11 March 2012, p. 1.
- 186. Mori, N.; Takahashi, T.; 2011 Tohoku Earthquake Tsunami Joint Survey Group (2012). "Nationwide Post Event Survey and Analysis of the 2011 Tohoku Earthquake Tsunami" (https://doi.org/10.1142%2FS0578563412500015). Coastal Engineering Journal. 54 (1): 1250001–1–1250001–27. Bibcode:2012CEngJ..5450001M (https://ui.adsabs.harvard.edu/abs/2012CEngJ..5450001M). doi:10.1142/S0578563412500015 (https://doi.org/10.1142%2FS0578563412500015). ISSN 2166-4250 (https://www.worldcat.org/issn/2166-4250). S2CID 129178685 (https://apii.semanticscholar.org/CorpusID:129178685).
- 187. Udo, K.; Takeda, Y.; Tanaka, H. (2016). "Coastal Morphology Change Before and After 2011 Off the Pacific Coast of Tohoku Earthquake Tsunami at Rikuzen-Takata Coast" (https://doi.org/10.1142%2FS0578563416400167). Coastal Engineering Journal. 58 (4): 1640016–1–1640016-16. Bibcode:2016CEngJ..5840016U (https://ui.adsabs.harvard.edu/abs/2016CEngJ..5840016U). doi:10.1142/S0578563416400167 (https://doi.org/10.1142%2FS0578563416400167). ISSN 2166-4250 (https://www.worldcat.org/issn/2166-4250).
- 188. <u>Jiji Press</u>, "42% didn't immediately flee tsunami", *The Japan Times*, 18 August 2011, p. 2.

- 189. "東北地方太平洋沖地震による津波被害を踏まえた津波警報の改善の方向性について(最終とりまとめ)" (http://www.jma.go.jp/jma/press/1109/12a/torimatome.pdf) (PDF). Japan Meteorological Agency. 12 September 2011. Retrieved 14 September 2011.
- 190. "津波警報の改善について" (http://www.data.jma.go.jp/svd/eqev/data/tsunami/kaizen/). Japan Meteorological Agency. Retrieved 1 April 2016.
- 191. "Evacuate all coastal areas immediately, Hawaii Civil Defense says" (http://www.staradvertiser. com/news/breaking/117783848.html). 11 March 2011. Archived (https://web.archive.org/web/20 110407005102/http://www.staradvertiser.com/news/breaking/117783848.html) from the original on 7 April 2011. Retrieved 13 March 2011.
- "Text of PTWC Pacific-wide tsunami warning" (http://www.prh.noaa.gov/hnl/tsunami\_msgs/HEB TSUPAC.201103110932). 11 March 2011. Archived (https://web.archive.org/web/20110316002 511/http://www.prh.noaa.gov/hnl/tsunami\_msgs/HEBTSUPAC.201103110932) from the original on 16 March 2011. Retrieved 13 March 2011.
- "Tsunami from Japanese quake prompts evacuation of 11,000 residents on Russia's Pacific islands" (https://web.archive.org/web/20120314063455/http://www.1310news.com/news/world/article/195950--tsunami-from-japanese-quake-prompts-evacuation-of-11-000-residents-on-russ ia-s-pacific-islands). 1310News.com. Associated Press. 11 March 2011. Archived from the original (http://www.1310news.com/news/world/article/195950--tsunami-from-japanese-quake-prompts-evacuation-of-11-000-residents-on-russia-s-pacific-islands) on 14 March 2012. Retrieved 13 March 2012.
- "Tsunami Warning and Advisory No. 7 issued 03/11/2011 at 3:39 am PST" (https://web.archive.org/web/20110316002507/http://wcatwc.arh.noaa.gov/2011/03/11/lhvpd9/07/messagelhvpd9-07.htm). Archived from the original (http://ntwc.arh.noaa.gov/2011/03/11/lhvpd9/07/messagelhvpd9-07.htm) on 16 March 2011. Retrieved 11 March 2011.
- "B.C. tsunami threat passes" (http://www.cbc.ca/news/canada/british-columbia/story/2011/03/1 1/tsunami-warnings-bc.html?ref=rss). Canada: Canadian Broadcasting Corporation. 11 March 2011. Archived (https://web.archive.org/web/20110407005102/http://www.cbc.ca/news/canada/british-columbia/story/2011/03/11/tsunami-warnings-bc.html?ref=rss) from the original on 7 April 2011. Retrieved 13 March 2011.
- 196. Helen Jung and Jeff Manning, "Waves bring destruction to Oregon's south coast", The Oregonian, 12 March 2011, p. 1+
- 197. "\$1.2M FEMA Tsunami Grant To Ore.'s Curry County Oregon Northwest News Story KTVZ Bend" (https://web.archive.org/web/20110728014649/http://www.ktvz.com/oregon-northwest/28204273/detail.html). Ktvz.com. 9 July 2011. Archived from the original (http://www.ktvz.com/oregon-northwest/28204273/detail.html) on 28 July 2011. Retrieved 7 September 2011.
- Twilight tsunami evacuation (http://www.couriermail.com.au/ipad/twilight-tsunami-evacuattion/st ory-fn6cc53j-1226021294350). Courier Mail (14 March 2011). Retrieved 3 April 2011. Archived (https://web.archive.org/web/20110407005104/http://www.couriermail.com.au/ipad/twilight-tsun ami-evacuattion/story-fn6cc53j-1226021294350) 7 April 2011 at the Wayback Machine
- 199. Girl, Bowen. (16 March 2011) Diary of a Bowen girl: Japan (http://bowendiaries.blogspot.com/2 011/03/japan.html). Bowendiaries.blogspot.com. Retrieved 3 April 2011. Archived (https://web.a rchive.org/web/20110331005019/http://bowendiaries.blogspot.com/2011/03/japan.html) 31 March 2011 at the Wayback Machine
- 200. "Tsunami destroys houses in Jayapura" (https://web.archive.org/web/20110315013946/http://www.thejakartapost.com/news/2011/03/12/tsunami-destroys-houses-jayapura.html). *The Jakarta*

- Post. Archived from the original (http://www.thejakartapost.com/news/2011/03/12/tsunami-destroys-houses-jayapura.html) on 15 March 2011. Retrieved 17 March 2011.
- 201. "PNG's Wewak hospital damaged by tsunami waves" (http://www.radioaustralianews.net.au/story.htm?id=38078). Australian Broadcasting Corporation. 16 March 2011. Archived (https://web.archive.org/web/20110407005103/http://www.radioaustralianews.net.au/story.htm?id=38078) from the original on 7 April 2011. Retrieved 17 March 2011.
- 202. Nakaso, Dan (14 March 2011) Tsunami damage estimate for Hawaii now tens of millions (http://www.staradvertiser.com/news/breaking/117965429.html) Star Advertiser. Retrieved 15 March 2011. Archived (https://web.archive.org/web/20110315014511/http://www.staradvertiser.com/news/breaking/117965429.html) 15 March 2011 at the Wayback Machine
- 203. "Tsunami washes away feathered victims west of Hawaii" (http://www.cnn.com/2011/US/03/18/tsunami.birds.deaths/?hpt=C2). CNN. 19 March 2011. Archived (https://web.archive.org/web/20120725071238/http://www.cnn.com/2011/US/03/18/tsunami.birds.deaths/?hpt=C2) from the original on 25 July 2012. Retrieved 19 March 2011.
- 204. "South Pacific islands hit by tsunami swells" (https://web.archive.org/web/20110407005108/http://www.staradvertiser.com/news/breaking/117828543.html). 11 March 2011. Archived from the original (http://www.staradvertiser.com/news/breaking/117828543.html#) on 7 April 2011.

  Retrieved 13 March 2011.
- 205. Tsunami Warning For Guam Extended Until 11 p.m (http://www.pacificnewscenter.com/index.ph p?option=com\_content&view=article&id=12303:tsunami-warning-for-guam-pushed-back-to-11-pm&catid=45:guam-news&Itemid=156). Pacificnewscenter.com (11 March 2011). Retrieved 3 April 2011. Archived (https://web.archive.org/web/20110407005102/http://www.pacificnewscenter.com/index.php?option=com\_content&view=article&id=12303:tsunami-warning-for-guam-pushed-back-to-11-pm&catid=45:guam-news&Itemid=156) 7 April 2011 at the Wayback Machine
- 206. Minor damage in Latin America by Japan's tsunami (http://www.channelnewsasia.com/stories/a fp\_asiapacific/view/1116127/1/.html) Archived (https://web.archive.org/web/20110316002508/http://www.channelnewsasia.com/stories/afp\_asiapacific/view/1116127/1/.html) 16 March 2011 at the Wayback Machine, Channel NewsAsia, 13 March 2011
- 207. (Spanish) Más de 200 casas dañadas dejó seguidilla de olas (https://web.archive.org/web/2011 0317002502/http://www.ansa.it/ansalatina/notizie/notiziari/chile/20110313183235232122.html). ANSA Latina. 13 March 2011.
- 208. (Spanish) Caldera: 80 viviendas resultaron destruidas en Puerto Viejo por efecto de las olas (ht tp://www.biobiochile.cl/2011/03/12/caldera-80-viviendas-resultaron-destruidas-en-puerto-viejo-tras-subida-de-mar.shtml). Radio Bio-Bio. 3 December 2011. Archived (https://web.archive.org/web/20110407005102/http://www.biobiochile.cl/2011/03/12/caldera-80-viviendas-resultaron-destruidas-en-puerto-viejo-tras-subida-de-mar.shtml) 7 April 2011 at the Wayback Machine
- 209. (Spanish) Más de 200 casas dañadas dejó seguidilla de olas que azotaron las costas chilenas (http://diario.latercera.com/2011/03/13/01/contenido/otros/12-62305-9-mas-de-200-casas-dana das-dejo-seguidilla-de-olas-que-azotaron-las-costas.shtml) La Tercera. 3 December 2011. Archived (https://web.archive.org/web/20110317002508/http://diario.latercera.com/2011/03/13/01/contenido/otros/12-62305-9-mas-de-200-casas-danadas-dejo-seguidilla-de-olas-que-azotar on-las-costas.shtml) 17 March 2011 at the Wayback Machine
- 210. Keall, Chris (13 March 2011). "Gareth Morgan's Galapagos hotel destroyed by tsunami" (http://www.nbr.co.nz/article/gareth-morgans-galapagos-hotel-destroyed-tsunami-ck-88155). *National Business Review*. Archived (https://web.archive.org/web/20110314173029/http://www.nbr.co.n

- Ziarlicie/garetii-morgans-galapagos-notel-destroyed-tsunami-dk-oo 1997 morn the original on 14 March 2011. Retrieved 15 September 2011.
- 211. "Ecuador Sends Aid To Galapagos After Islands Hit By Tsunami From Japan" (http://latindispatch.com/2011/03/15/ecuador-sends-aid-to-galapagos-after-islands-hit-by-tsunami-from-japan/). Latin American News Dispatch. 15 March 2011. Archived (https://web.archive.org/web/2011040 7005102/http://latindispatch.com/2011/03/15/ecuador-sends-aid-to-galapagos-after-islands-hit-by-tsunami-from-japan/) from the original on 7 April 2011. Retrieved 17 March 2011.
- 212. Tsunami Aftermath in Galapagos: Update from CDRS' Director Dr. J. Gabriel Lopez (https://web.archive.org/web/20110331005038/http://www.galapagos.org/2008/index.php?id=287).

  Galapagos.org. Retrieved 3 April 2011.
- 213. 「津波 太平洋を往復」Nikkei 2 May 2014 Morning News
- 214. 2014-05-01 <u>Japan Geoscience Union</u>, <u>Meteorological Research Institute</u> visiting scholar Masami Okada.
- 215. "Japan tsunami caused icebergs to break off in Antarctica" (http://www.esa.int/esaCP/SEMV87 JTPQG\_index\_0.html). European Space Agency. 9 August 2011.
- 216. Brunt, Kelly M.; Emile A. Okal; Douglas R. MacAyeal (1 October 2011). "Antarctic ice-shelf calving triggered by the Honshu (Japan) earthquake and tsunami, March 2011" (https://doi.org/10.3189%2F002214311798043681). Journal of Glaciology. 57 (205): 785–788.

  Bibcode:2011JGlac..57..785B (https://ui.adsabs.harvard.edu/abs/2011JGlac..57..785B).

  doi:10.3189/002214311798043681 (https://doi.org/10.3189%2F002214311798043681). (fee required for full article)
- 217. Japan tsunami victim's soccer ball found in Alaska (http://www.sfgate.com/cgi-bin/article.cgi?f=/c/a/2012/04/23/MNC51O7MBK.DTL) 24 April 2012. Associated Press
- 218. "Tsunami motorcycle owner located in Japan" (http://www.cbc.ca/news/canada/british-columbia/story/2012/05/01/bc-tsunami-motorcycle-owner.html). Canadian Broadcasting Corporation. 1 May 2012. Retrieved 22 August 2013.
- 219. "An earthquake in Japan caused large waves in Norwegian fjords" (https://phys.org/news/2013-08-earthquake-japan-large-norwegian-fjords.html). Phys.org. 13 August 2013. Retrieved 25 May 2022.
- 220. Oskin, Becky (18 August 2013). "Norway's weird waves traced to Japan quake" (https://www.nbcnews.com/sciencemain/norways-weird-waves-traced-japan-quake-6c10946754).

  Nbcnews.com. Retrieved 25 May 2022.
- 221. "特-4 東日本大震災による死者の死因等について(平成24年3月11日現在)[Table 4: Causes of deaths in East Japan Earthquake (as of 11 March 2012)]". 平成24年警察白書 (https://web.archive.org/web/20130129201409/https://www.npa.go.jp/hakusyo/h24/toukei/00/0-04.xls) [White Paper of the Police, 2012]. Archived from the original (https://www.npa.go.jp/hakusyo/h24/toukei/00/0-04.xls) on 29 January 2013. {{cite book}}: work= ignored (help)
- 222. "平成23年(2011年)東北地方太平洋沖地震(東日本大震災)について(第162報)(令和4年3月8日)" (https://web.archive.org/web/20220827123449/https://www.fdma.go.jp/disaster/higas hinihon/items/162.pdf) [Press release no. 162 of the 2011 Tohuku earthquake] (PDF). 総務省消防庁災害対策本部 [Fire and Disaster Management Agency]. Archived from the original (https://www.fdma.go.jp/disaster/higashinihon/items/162.pdf) (PDF) on 27 August 2022. Retrieved 23 September 2022. Page 31 of the PDF file.
- 223. "平成23年(2011年)東北地方太平洋沖地震(東日本大震災)について(第162報)(令和4年 3月8日)" (https://web.archive.org/web/20220827123449/https://www.fdma.go.jp/disaster/higas

- hinihon/items/162.pdf) [Press release no. 162 of the 2011 Tohuku earthquake] (PDF). 総務省消防庁災害対策本部 [Fire and Disaster Management Agency]. Archived from the original (https://www.fdma.go.jp/disaster/higashinihon/items/161.pdf) (PDF) on 27 August 2022. Retrieved 23 September 2022. Page 31 of the PDF file.
- 224. "平成23年(2011年)東北地方太平洋沖地震(東日本大震災)について(第162報)(令和4年3月8日)" (https://web.archive.org/web/20220827123449/https://www.fdma.go.jp/disaster/higashinihon/items/162.pdf) [Press release no. 162 of the 2011 Tohuku earthquake] (PDF). 総務省消防庁災害対策本部 [Fire and Disaster Management Agency]. Archived from the original (https://www.fdma.go.jp/disaster/higashinihon/items/161.pdf) (PDF) on 27 August 2022. Retrieved 23 September 2022. Page 31 of the PDF file.
- 225. "原発事故・7年後の「英雄たち」 1万2000人の作業員が健康調査に応じない理由" (https://web.archive.org/web/20180509013233/https://www.nhk.or.jp/gendai/kiji/084/) [7 years after the nuclear accident. Reason why 12,000 "Hero" workers do not respond to health surveys]. NHK. 12 March 2018. Archived from the original (https://www.nhk.or.jp/gendai/kiji/084/) on 9 May 2018.
- 226. Parry, Richard Lloyd (24 August 2017). "The school beneath the wave: the unimaginable tragedy of Japan's tsunami" (https://www.theguardian.com/world/2017/aug/24/the-school-bene ath-the-wave-the-unimaginable-tragedy-of-japans-tsunami). *The Guardian*.
- 227. 3. 11「震災関連死」という問い 福島県の分析を通して (https://nc.chukyo-u.ac.jp/gendaisyaka i/kiyou/2014/2014\_08\_02\_08noguchi.pdf) Archived (https://web.archive.org/web/20171029120 949/https://nc.chukyo-u.ac.jp/gendaisyakai/kiyou/2014/2014\_08\_02\_08noguchi.pdf) 29 October 2017 at the Wayback Machine 野口典子
- 228. 福島の震災関連死2000人超す 原発避難の長期化影響 (https://www.nikkei.com/article/DGXLAS DG28HAN\_Y5A221C1CR8000/) 28 December 2015 Nikkei
- 229. Smith, Alexander (10 September 2013). "Fukushima evacuation has killed more than earthquake and tsunami, survey says" (http://worldnews.nbcnews.com/\_news/2013/09/10/2042 0833-fukushima-evacuation-has-killed-more-than-earthquake-and-tsunami-survey-says?lite). Archived (https://web.archive.org/web/20131027031039/http://worldnews.nbcnews.com/\_news/2013/09/10/20420833-fukushima-evacuation-has-killed-more-than-earthquake-and-tsunami-survey-says?lite) from the original on 27 October 2013. Retrieved 11 September 2013.
- 230. "Stress-induced deaths in Fukushima top those from 2011 natural disasters" (https://web.archive.org/web/20130927033901/http://mainichi.jp/english/english/newsselect/news/20130909p2a00m0na009000c.html). Archived from the original (http://mainichi.jp/english/english/english/newsselect/news/20130909p2a00m0na009000c.html) on 27 September 2013.
- 231. McCurry, Justin (15 March 2011). "Japan earthquake: 100,000 children displaced, says charity" (https://www.theguardian.com/world/2011/mar/15/japan-earthquake-children-displaced-charity). The Guardian. London. Archived (https://web.archive.org/web/20220605193343/http://www.guardian.co.uk/world/2011/mar/15/japan-earthquake-children-displaced-charity/print) from the original on 5 June 2022. Retrieved 15 March 2011.
- 232. Kyodo News, "More quake orphan benefits sought (http://search.japantimes.co.jp/cgi-bin/nn20 110918a3.html)", *The Japan Times*, 18 September 2011, p. 1.
- 233. Agence France-Presse/Jiji Press, "At least 82 children were orphaned by disaster, government says", *The Japan Times*, 10 April 2011, p. 2.
- 234. Kyodo News, "Grandparents stifle grief to raise orphaned boy (http://www.japantimes.co.jp/text/nn20120223f1.html)", *The Japan Times*, 23 February 2012, p. 3.

- 235. Kyodo News, "Tōhoku teen feels guilt of being lone survivor (http://www.japantimes.co.jp/text/n n20120224f1.html)", *The Japan Times*, 24 February 2012, p. 3.
- 236. Kyodo News, "378 students killed, 158 missing in disaster (http://search.japantimes.co.jp/cgi-bin/nn20110429a4.html)", *The Japan Times*, 29 April 2011, p. 2. The victims included 234 elementary, 111 junior high and 191 high school students. Direct quote: "Out of the 378 students confirmed dead, 273 were in Miyagi, 59 in Fukushima and 46 in Iwate. The list of missing students is made up of 74 in Miyagi, 52 in Iwate and 32 in Fukushima." As of 25 December 2011, 342 elementary and junior high school students were declared dead or missing (Kyodo News, "3/11 tsunami killed 35% of students 'saved' by parents (http://www.japantimes.co.jp/text/nn20111225a8.html)", *Japan Times*, 25 December 2011, p. 2.)
- Associated Press, "Loss-staggered school reopens (http://search.japantimes.co.jp/cgi-bin/nn20 110419f1.html) Archived (https://web.archive.org/web/20110514084752/http://search.japantimes.co.jp/cgi-bin/nn20110419f1.html) 14 May 2011 at the Wayback Machine", Japan Times, 19 April 2011, p. 3.
- 238. Kyodo News, "Loss-hit Ishinomaki school opens (http://search.japantimes.co.jp/cgi-bin/nn2011 0422a7.html)", *The Japan Times*, 22 April 2011, p. 2.
- Xyodo News, "School that lost 70% of its pupils mourns (http://search.japantimes.co.jp/cgi-bin/nn20110429a1.html) Archived (https://web.archive.org/web/20110502025707/http://search.japantimes.co.jp/cgi-bin/nn20110429a1.html) 2 May 2011 at the Wayback Machine", Japan Times, 29 April 2011, p. 1.
- 240. "Japan confirms death of 19 foreigners in March 11 quake, tsunami" (https://archive.today/2011 0407225755/http://www.japantoday.com/category/national/view/japan-confirms-death-of-19-for eigners-in-march-11-quake-tsunami). Kyodo News. 5 April 2011. Archived from the original (htt p://www.japantoday.com/category/national/view/japan-confirms-death-of-19-foreigners-in-marc h-11-quake-tsunami) on 7 April 2011. Retrieved 7 April 2011.
- 241. "Body of second American found in Japan" (http://edition.cnn.com/2011/WORLD/asiapcf/04/06/japan.american.death/index.html). CNN. 7 April 2011. Archived (https://web.archive.org/web/20110408074651/http://edition.cnn.com/2011/WORLD/asiapcf/04/06/japan.american.death/index.html) from the original on 8 April 2011. Retrieved 7 April 2011.
- 242. "Quebec priest killed in Japanese tsunami" (https://archive.today/20191210210804/https://www.www.bcitation.org/5xmGRgwnS?url=http://www.montrealgazette.com/news/Quebec%20priest%20killed%20Japanese%20tsunami/4432920/story.html). Montreal Gazette. Montreal. 13 March 2011. Archived from the original (https://montrealgazette.com/news/Quebec+priest+killed+Japanese+tsunami/4432920/story.html) on 10 December 2019. Retrieved 7 April 2011.
- 243. Shinde, Jayesh (11 March 2011). "Google Person Finder for Japan Earthquake/Tsunami launched" (https://web.archive.org/web/20110407005114/http://www.pcworld.in/news/google-person-finder-japan-earthquaketsunami-launched-46662011). *PC World*. Archived from the original (http://www.pcworld.in/news/google-person-finder-japan-earthquaketsunami-launched-46662011) on 7 April 2011. Retrieved 11 March 2011.
- 244. "Person finder" (https://web.archive.org/web/20110311101754/http://japan.person-finder.appspot.com/?lang=en) (Japan ed.). Appspot. Archived from the original (http://japan.person-finder.appspot.com/?lang=en) on 11 March 2011.
- 245. Wines, Michael (23 March 2011). "As Tsunami Robbed Life, It Also Robs Rite of Death" (https://www.nytimes.com/2011/03/24/world/asia/24burial.html?pagewanted=all). The New York Times.

  Archived (https://web.archive.org/web/20110326164851/http://www.nytimes.com/2011/03/24/world/asia/24burial.html) from the original on 26 March 2011. Potrioved 11 April 2011

- Unurasiarzabunai.niini noni ine onginai on zo maion zoti. Nemeved ti Apin zoti.
- 246. Nishikawa, Yoko (23 March 2011). "Quake-ravaged Japan digs mass graves" (https://web.archive.org/web/20110407005114/http://af.reuters.com/article/worldNews/idAFTRE72M1JF2011032 3?sp=true). Reuters. Archived from the original (https://af.reuters.com/article/worldNews/idAFTRE72M1JF20110323?sp=true) on 7 April 2011. Retrieved 27 March 2011.
- 247. Allen, Nick (24 March 2011). "Japan earthquake: country begins burying dead in mass graves" (https://www.telegraph.co.uk/news/worldnews/asia/japan/8398419/Japan-earthquake-country-begins-burying-dead-in-mass-graves.html). *The Daily Telegraph*. London. Archived (https://web.archive.org/web/20110407005101/http://www.telegraph.co.uk/news/worldnews/asia/japan/8398419/Japan-earthquake-country-begins-burying-dead-in-mass-graves.html) from the original on 7 April 2011. Retrieved 27 March 2011.
- 248. Wines, Michael (24 March 2011). "As Tsunami Robbed Life, It Also Robs Rite of Death" (https://www.nytimes.com/2011/03/24/world/asia/24burial.html?src=me&pagewanted=all). The New York Times. pp. A12. Archived (https://web.archive.org/web/20120425060434/http://www.nytimes.com/2011/03/24/world/asia/24burial.html?src=me&pagewanted=all) from the original on 25 April 2012. Retrieved 27 March 2011.
- 249. "Burials in Quake-Hit Towns Deepen Japan's Tragedy" (https://www.nytimes.com/aponline/201 1/03/27/world/asia/AP-AS-Japan-Earthquake-Burials.html). The New York Times. Associated Press. 27 March 2011. Retrieved 27 March 2011.
- 250. Kyodo News, "GSDF member dies during relief", *The Japan Times*, 28 May 2011, p. 2.
- 251. Kyodo News, "Illness, suicides drive up disaster-linked toll (http://www.japantimes.co.jp/text/nn 20120304a3.html)", *The Japan Times*, 4 March 2012, p. 2.
- 252. Jiji Press, "Disaster reconstruction work has claimed 18 lives so far (http://www.japantimes.co.jp/text/nn20120606a2.html)", *The Japan Times*, 6 June 2012, p. 1
- 253. "California tsunami death: NorCal man drowns trying to photograph tsunami KSWB" (https://www.webcitation.org/5y2abuKBA?url=http://www.fox5sandiego.com/news/rss/kswb-california-tsunami-death-norcal-man-drowns-trying-to-photograph-tsunami-20110311,0,7429447.story?track=rss). Fox5sandiego.com. Archived from the original (http://www.fox5sandiego.com/news/rss/kswb-california-tsunami-death-norcal-man-drowns-trying-to-photograph-tsunami-20110311,0,7429447.story?track=rss) on 18 April 2011. Retrieved 14 March 2011.
  - "Man swept out to sea by tsunami was Bend native" (http://www.oregonlive.com/pacific-northwest-news/index.ssf/2011/03/oregon\_coast\_tsunami\_dustin\_weber.html). *The Oregonian*. 13 March 2011. Archived (https://www.webcitation.org/5xD7NuM1U?url=http://www.oregonlive.com/pacific-northwest-news/index.ssf/2011/03/oregon\_coast\_tsunami\_dustin\_weber.html) from the original on 15 March 2011. Retrieved 27 March 2011.
  - "Klamath tsunami victim identified; search comes up empty" (https://www.webcitation.org/5y2ac vxkv?url=http://www.times-standard.com/ci\_17605586?source=most\_viewed). *The Times-Standard*. Eureka, CA. 13 March 2011. Archived from the original (http://www.times-standard.com/ci\_17605586?source=most\_viewed) on 18 April 2011. Retrieved 27 March 2011.
- 254. "film shown by BBC showing only rubble where there were buildings" (https://www.bbc.co.uk/news/world-asia-pacific-12727879). BBC News. 13 March 2011. Archived (https://web.archive.org/web/20110314163437/http://www.bbc.co.uk/news/world-asia-pacific-12727879) from the original on 14 March 2011. Retrieved 14 March 2011.
- 255. "Before-and-after satellite photographs of devastated regions" (https://picasaweb.google.com/1 18079222830783600944/Japan#). Archived (https://web.archive.org/web/20110313104733/https://picasaweb.google.com/118079222830783600944/Japan) from the original on 13 March

- 2011. Retrieved 14 March 2011.
- 256. "animated images showing undamaged places become damaged" (https://www.bbc.co.uk/new\_s/world-asia-pacific-12731781). BBC. 14 March 2011. Archived (https://web.archive.org/web/20\_110316002534/http://www.bbc.co.uk/news/world-asia-pacific-12731781) from the original on 16 March 2011. Retrieved 15 March 2011.
- 257. Onishi, Norimitsu (13 March 2011). "Seawalls Offered Little Protection Against Tsunami's Crushing Waves" (https://www.nytimes.com/2011/03/14/world/asia/14seawalls.html). *The New York Times*. Archived (https://web.archive.org/web/20110314181214/http://www.nytimes.com//2011//03//14//world//asia//14seawalls.html) from the original on 14 March 2011. Retrieved 15 March 2011.
- 258. NHK, "190,000 buildings damaged by 11 March quake", 3 April 2011.
- 259. Kyodo News, "Fishermen to Tepco: Don't release water (http://search.japantimes.co.jp/cgi-bin/n n20110609a1.html)", *The Japan Times*, 9 June 2011, p. 1.
- 260. Agence France-Presse/Jiji Press, "Radiation, legalities complicate cleanup efforts", *The Japan Times*, 9 April 2011, p. 2.
- 261. Kamiya, Setsuko, "Debris removal, recycling daunting, piecemeal labor (http://search.japantime s.co.jp/cgi-bin/nn20110630f1.html)", *The Japan Times*, 30 June 2011, p. 3.
- 262. "Police Countermeasures and Damage Situation associated with 2011 Tohoku district off the Pacific Ocean Earthquake March 10, 2021" (https://www.npa.go.jp/news/other/earthquake2011/pdf/higaijokyo\_e.pdf) (PDF). National Police Agency of Japan. Archived (https://web.archive.org/web/20170922194205/https://www.npa.go.jp/news/other/earthquake2011/pdf/higaijokyo\_e.pdf) (PDF) from the original on 22 September 2017. Retrieved 10 September 2018.
- 263. Saira Syed "Japan quake: Infrastructure damage will delay recovery" (https://www.bbc.co.uk/news/business-12756379) 16 March 2011 BBC News Retrieved 18 March 2011. Archived (https://web.archive.org/web/20110317034816/http://www.bbc.co.uk/news/business-12756379) 17 March 2011 at the Wayback Machine
- 264. "Japanese PM: 'Toughest' crisis since World War II" (http://edition.cnn.com/2011/WORLD/asiap cf/03/13/japan.quake/index.html?iref=NS1). CNN. 13 March 2011. Archived (https://web.archive.org/web/20110331005014/http://edition.cnn.com/2011/WORLD/asiapcf/03/13/japan.quake/index.html?iref=NS1) from the original on 31 March 2011. Retrieved 12 March 2012.
- 265. NPR Staff and Wires (14 March 2011). "Millions of Stricken Japanese Lack Water, Food, Heat" (https://www.npr.org/2011/03/14/134527591/millions-of-stricken-japanese-lack-water-food-heat). NPR. Archived (https://web.archive.org/web/20110317024854/http://www.npr.org/2011/03/14/134527591/millions-of-stricken-japanese-lack-water-food-heat) from the original on 17 March 2011. Retrieved 16 March 2011. "Nearly 1.5 million households had gone without water since the quake struck."
- 266. Kyodo News, "Applications to deregister cars lost in tsunami soar (http://search.japantimes.co.j p/cgi-bin/nn20110616a4.html), *The Japan Times*, 16 June 2011, p. 1.
- 267. "Snow piles more misery on Japan's devastated northeast" (https://web.archive.org/web/20170 202011145/https://www.reuters.com/article/us-japan-quake-snow-idUSTRE72F7AD20110316). Reuters. 16 March 2011. Archived from the original (https://www.reuters.com/article/us-japan-quake-snow-idUSTRE72F7AD20110316) on 2 February 2017.
- 268. "無情の雪 増す疲労 沿岸真冬並み寒さ 「とにかく燃料必要」" (http://iwate-archive.pref.iwate.j p/wp/?kiseki-year-cat=2011年) [Merciless snow, increasing weariness, coastal towns are freezing like winter] //wate Nippo 17 March 2011 Archived (https://web.archive.org/web/20170

- 912091457/http://iwate-archive.pref.iwate.jp/wp/?kiseki-year-cat=2011%E5%B9%B4) from the original on 12 September 2017. Retrieved 8 August 2021.
- 269. "過去の気象データ検索 > 仙台 2011年3月(日ごとの値) 主な要素" (https://archive.today/202104 12082227/https://www.data.jma.go.jp/obd/stats/etrn/view/daily\_s1.php?prec\_no=34&block\_no=47590&year=2011&month=03&day=17&view=) [Past meteorological data search: Sendai, March 2011, Daily values]. *Japan Meteorological Agency*. Archived from the original (https://www.data.jma.go.jp/obd/stats/etrn/view/daily\_s1.php?prec\_no=34&block\_no=47590&year=2011&month=03&day=17&view=) on 12 April 2021. Retrieved 12 April 2021.
- 270. Jesse Allen and Robert Simmon. "Earthquake and Tsunami near Sendai, Japan" (https://web.a rchive.org/web/20190117031930/https://earthobservatory.nasa.gov/images/49756/earthquake-and-tsunami-near-sendai-japan). NASA Earth Observatory. Archived from the original (https://earthobservatory.nasa.gov/images/49756/earthquake-and-tsunami-near-sendai-japan) on 17 January 2019.
- 271. Kim, Kyung-Hoon; Sagolj, Damir (16 March 2011). "Pictures: Snowfall in Japan" (https://www.reuters.com/news/picture/snowfall-in-japan-idUSRTR2JYEV). *Reuters*.
- 272. Sim, David (29 December 2016). "60 powerful photos of the earthquake and tsunami that hit Japan five years ago" (https://www.ibtimes.co.uk/2011-earthquake-tsunami-60-powerful-photos -disaster-that-hit-japan-five-years-ago-1548255). *International Business Times*.
- 273. "Drowning in Plastics Marine Litter and Plastic Waste Vital Graphics" (http://www.unep.org/resources/report/drowning-plastics-marine-litter-and-plastic-waste-vital-graphics). UNEP UNEr UN
- 274. "Status of Japanese ports 5 days after devastating quake and tsunami" (http://www.mb.com.ph/articles/309623/status-japanese-ports-5-days-after-devastating-quake-and-tsunami). Reuters. 15 March 2011. Archived (https://web.archive.org/web/20110407005150/http://www.mb.com.ph/articles/309623/status-japanese-ports-5-days-after-devastating-quake-and-tsunami) from the original on 7 April 2011. Retrieved 15 March 2011.
- 275. *Nihon Keizai Shimbun*, "90 percent of major transport networks back in operation", 29 March 2011.
- 276. Fukada, Takahiro, "Iwate fisheries continue struggle to recover (http://search.japantimes.co.jp/c gi-bin/nn20110921f1.html)", *The Japan Times*, 21 September 2011, p. 3.
- 277. Jiji Press, "Most disaster-hit fish ports back up (http://www.japantimes.co.jp/text/nn20120526a 7.html)", *The Japan Times*, 26 May 2012, p. 2
- 278. "Tokyo Disneyland hit by liquefaction after quake" (http://www.channelnewsasia.com/stories/afp\_asiapacific/view/1115810/1/.html). MediaCorp Channel NewsAsia. 11 March 2011. Retrieved 11 March 2011.
- 279. "Japan issues top tsunami warning after major quake" (http://www.channelnewsasia.com/storie s/afp\_asiapacific/view/1115777/1/.html). MediaCorp Channel NewsAsia. 11 March 2011.

  Retrieved 11 March 2011.
- 280. "Japan's Afternoon of Horror" (http://gulftoday.ae/portal/067b285e-6644-4460-b882-f3e809f3b3 e7.aspx). The Gulf Today. 12 March 2011. Archived (https://www.webcitation.org/5xA4lpQXu?u rl=http://gulftoday.ae.nyud.net/portal/067b285e-6644-4460-b882-f3e809f3b3e7.aspx) from the original on 13 March 2011. Retrieved 13 March 2011.
- 281. "Dam Breaks in Northeast Japan, Washes Away Homes" (http://www.arabtimesonline.com/NewsDetails/tabid/96/smid/414/ArticleID/166581/reftab/149/t/Dam-breaks-in-northeast-Japan-was

- nes-away-nomes/Detault.aspx). *Arab Times Online*. 12 March 2011. Archived (https://web.archive.org/web/20110407005129/http://www.arabtimesonline.com/NewsDetails/tabid/96/smid/414/ArticleID/166581/reftab/149/t/Dam-breaks-in-northeast-Japan-washes-away-homes/Default.aspx) from the original on 7 April 2011. Retrieved 13 March 2012.
- 282. Azuma, Kita (12 March 2011). "Pacific Ocean coast Earthquake" (https://web.archive.org/web/2 0110413124311/http://sankei.jp.msn.com/affairs/news/110312/dst11031205010058-n1.htm) (in Japanese). MSN. Archived from the original (https://sankei.jp.msn.com/affairs/news/110312/dst 11031205010058-n1.htm) on 13 April 2011. Retrieved 14 March 2011.
- 283. ダム決壊 5棟流出 福島・須賀川 (https://archive.today/20240522080617/https://www.webcitation.org/5xVc4ZWPh?url=http://webcache.googleusercontent.com.nyud.net/search%3Fq=cache: UHJQVILqrmAJ:jyoho.kahoku.co.jp/member/backnum/news/2011/03/20110313t63033.htm) (in Japanese). Fukushima News. 13 March 2011. Archived from the original (http://jyoho.kahoku.co.jp/member/backnum/news/2011/03/20110313t63033.htm) on 22 May 2024. Retrieved 14 March 2011.
- 284. "Death toll from powerful Japan quake likely to top 1,000" (https://web.archive.org/web/201106 02012213/http://english.kyodonews.jp/news/2011/03/76945.html). Archived from the original (http://english.kyodonews.jp/news/2011/03/76945.html) on 2 June 2011. Retrieved 6 May 2018.
- 285. ダム決壊 8人が行方不明 須賀川・藤沼ルポ (https://archive.today/20240522080656/https://www.webcitation.org/5xVcpnmX5?url=http://yamba-net.org/modules/news/index.php%3Fpage=article&storyid=1191) (in Japanese). Fukushima News. 12 March 2011. Archived from the original (http://www.kahoku.co.jp/news/2011/03/20110312t63012.htm) on 22 May 2024. Retrieved 14 March 2011.
- 286. "A quick report on Japanese Dams after the Earthquake" (http://www.chincold.org.cn/dams/NewsEvents/webinfo/2011/03/1299639147955756.htm). Chinese National Committee on Large Dams. 12 March 2011. Archived (https://web.archive.org/web/20110326061929/http://www.chincold.org.cn/dams/NewsEvents/webinfo/2011/03/1299639147955756.htm) from the original on 26 March 2011. Retrieved 15 March 2011.
- 287. Uranaka, Taiga; Kwon, Ki Joon (14 March 2011). "Quake-hit Japan battles to avert radiation leak" (https://web.archive.org/web/20110316002509/http://nz.news.yahoo.com/a/-/newshome/9010969/quake-hit-japan-battles-to-avert-radiation-leak/). Reuters. Archived from the original (http://nz.news.yahoo.com/a/-/newshome/9010969/quake-hit-japan-battles-to-avert-radiation-leak/) on 16 March 2011. Retrieved 14 March 2011.
- 288. Nomiyama, Chiz (21 March 2011). "Factbox: Japan disaster in figures" (https://www.reuters.com/article/us-japan-quake-numbers-idUSTRE72K0YJ20110321). Reuters. Archived (https://web.archive.org/web/20110324003705/http://www.reuters.com/assets/print?aid=USTRE72K0YJ20110321) from the original on 24 March 2011. Retrieved 21 March 2011.
- 289. Inajima, Tsuyoshi; Okada, Yuji (11 March 2011) "Japanese Quake Forces Evacuation Near Nuclear Reactor; Oil Refinery Burns" (https://www.bloomberg.com/news/2011-03-11/cosmo-oil-refinery-set-on-fire-nuclear-power-reactors-shut-by-earthquake.html), Bloomberg L.P.. Retrieved 13 March 2012.
- 290. Kyodo News, "Utilities' monopoly on power backfires (http://search.japantimes.co.jp/cgi-bin/nn2 0110330a4.html)", *The Japan Times*, 30 March 2011, p. 2. Archived (https://web.archive.org/web/20110331005057/http://search.japantimes.co.jp/cgi-bin/nn20110330a4.html) 31 March 2011 at the Wayback Machine
- 291. "Power Outage To Deal Further Blows To Industrial Output" (http://e.nikkei.com/e/fr/tnks/Nni201 10313D13JFF08.htm). Nikkei.com. 14 March 2011. Archived (https://web.archive.org/web/2011

- 0316123233/http://e.nikkei.com/e/fr/tnks/Nni20110313D13JFF08.htm) from the original on 16 March 2011. Retrieved 14 March 2011.
- 292. "東京電力ホームページ エネルギーの最適サービスを通じてゆたかで快適な環境の実現に貢献します –" (http://www.tepco.co.jp/index-j.html). Tokyo Electric Power Company. Archived (https://web.archive.org/web/20110227080052/http://www.tepco.co.jp/index-j.html) from the original on 27 February 2011. Retrieved 13 March 2011.
- 293. "News" (https://web.archive.org/web/20110315214413/http://www.nikkansports.com/general/news/f-gn-tp0-20110313-748042.html). Nikkan Sports. Archived from the original (http://www.nikkansports.com/general/news/f-gn-tp0-20110313-748042.html) on 15 March 2011. Retrieved 13 March 2011.
- 294. Joe, Melinda, "Kanto area works on energy conservation (http://search.japantimes.co.jp/cgi-bin/fs20110317a3.html)", *The Japan Times*, 17 March 2011, p. 11. Archived (https://web.archive.org/web/20110407005138/http://search.japantimes.co.jp/cgi-bin/fs20110317a3.html) 7 April 2011 at the Wayback Machine
- A legacy from the 1800s leaves Tokyo facing blackouts (http://www.itworld.com/business/14062 6/legacy-1800s-leaves-tokyo-facing-blackouts), ITworld, 18 March 2011 Archived (https://web.a rchive.org/web/20110407005141/http://www.itworld.com/business/140626/legacy-1800s-leaves -tokyo-facing-blackouts) 7 April 2011 at the Wayback Machine
- 296. Hongo, Jun, "One certainty in the crisis: Power will be at a premium (http://search.japantimes.c o.jp/cgi-bin/nn20110316a6.html)", *The Japan Times*, 16 March 2011, p. 2. Archived (https://web.archive.org/web/20110407005142/http://search.japantimes.co.jp/cgi-bin/nn20110316a6.html) 7 April 2011 at the Wayback Machine
- 297. NHK, "Steel makers provide TEPCO with electricity", 27 March 2011.
- 298. Nakata, Hiroko, "Auto industry agrees to adopt weekend work shifts (http://search.japantimes.c o.jp/cgi-bin/nb20110520a1.html)", *The Japan Times*, 20 May 2011, p. 1.
- 299. Rubin, Jeffrey "Setsuden Poised to Replace Nuclear Power in Japan " (https://huffingtonpost.c om/jeffrey-rubin/setsuden-japan-nuclear-free\_b\_916123.html)"The Huffington Post", 4 August 2011. Retrieved 6 February 2011
- 節電について (http://www.tepco.co.jp/setsuden/index-j.html) Archived (https://web.archive.org/web/20181006235520/http://www.tepco.co.jp/setsuden/index-j.html) 6 October 2018 at the Wayback Machine, 今夏の電力需給状況について (http://www.tepco.co.jp/setsuden/pdf/index01-j.pdf) Archived (https://web.archive.org/web/20111027042708/http://www.tepco.co.jp/setsuden/pdf/index01-j.pdf) 27 October 2011 at the Wayback Machine, 最大電力の動向 (http://www.tepco.co.jp/setsuden/pdf/index02-j.pdf) Archived (https://web.archive.org/web/20111027050021/http://www.tepco.co.jp/setsuden/pdf/index02-j.pdf) 27 October 2011 at the Wayback Machine TEPCO, Access Date: 9 October 2011
- 301. 7月分の電力需給実績について (http://www.tohoku-epco.co.jp/news/supply/1183476\_1068.html)
  Archived (https://web.archive.org/web/20170801234411/http://www.tohoku-epco.co.jp/news/supply/1183476\_1068.html) 1 August 2017 at the Wayback Machine TEP, 26 August 2011
- 302. 8月分の電力需給実績について (http://www.tohoku-epco.co.jp/news/supply/1183523\_1068.html) Archived (https://web.archive.org/web/20170801234345/http://www.tohoku-epco.co.jp/news/supply/1183523\_1068.html) 1 August 2017 at the Wayback Machine TEP, 28 September 2011
- 303. 9月定例社長記者会見概要 (http://www.tohoku-epco.co.jp/news/press/1183530\_1067.html)
  Archived (https://web.archive.org/web/20170801234342/http://www.tohoku-epco.co.jp/news/press/1183530\_1067.html) 1 August 2017 at the Wayback Machine TEP\_10 September 2011

CONTROL CONTROL TO THE TENT OF THE TENT OF

- 304. 政府、今夏は節電要請せず 東日本大震災後初 (http://www.nikkei.com/article/DGXLASFS13H0X \_T10C16A5EAF000/) Nikkei, 13 May 2016
- 305. 「節電なし」初の夏が来る 窮地を救う省・再・新 (http://www.nikkei.com/article/DGXLASDZ2 8H0I\_Y6A620C1000000/) Nikkei, 28 June 2016
- 306. 今夏の節電要請見送り 安定的な供給可能 (https://mainichi.jp/articles/20170422/k00/00m/020/0 66000c/) Mainichi Shimbun, 21 May 2017
- 307. Fernandez, Clarence (14 March 2011). "Japan's shipping, energy sectors begin march back from quake" (https://www.reuters.com/article/us-japan-commodities-idUSTRE72D1X320110314). Reuters. Archived (https://web.archive.org/web/20110316002818/http://www.reuters.com/assets/print?aid=USTRE72D1X320110314) from the original on 16 March 2011. Retrieved 14 March 2011.
- 308. Watkins, Eric (11 March 2011). "After 8.9 quake, explosion hits pchem complex in Japan" (htt p://www.pennenergy.com/index/petroleum/display.0223973745.articles.oil-gas-journal.general-interest-2.20100.march-2011.after-8\_9\_quake\_\_explosion.html). Oil & Gas Journal. PennEnergy.com.
- Japan earthquake causes oil refinery inferno (https://web.archive.org/web/20110313123422/http://www.telegraph.co.uk/news/worldnews/asia/japan/8375497/Japan-earthquake-causes-oil-refinery-inferno.html) *The Daily Telegraph*, London, 11 March 2011
- 310. "LPG Tanks Fire Extinguished at Chiba Refinery (5th Update)" (http://www.cosmo-oil.co.jp/eng/information/110321/index.html). Cosmo-oil.co.jp. 11 March 2011. Archived (https://web.archive.org/web/20110728014808/http://www.cosmo-oil.co.jp/eng/information/110321/index.html) from the original on 28 July 2011. Retrieved 7 September 2011.
- Fires, safety checks take out Japanese refineries (http://www.argusmedia.com/pages/NewsBod y.aspx?menu=yes&id=743808&print=yes)*Argus Media*, 14 March 2011. Retrieved 18 March 2011. Archived (https://web.archive.org/web/20110407005131/http://www.argusmedia.com/pages/NewsBody.aspx?menu=yes&id=743808&print=yes) 7 April 2011 at the Wayback Machine
- Japanese refiners try to offset shortages (http://www.argusmedia.com/pages/NewsBody.aspx? menu=yes&id=743987&print=yes)*Argus Media*, 15 March 2011. Retrieved 18 March 2011. Archived (https://web.archive.org/web/20110407005133/http://www.argusmedia.com/pages/NewsBody.aspx?menu=yes&id=743987&print=yes) 7 April 2011 at the Wayback Machine
- 313. Osamu Tsukimori; Mayumi Negishi (11 March 2011). "JX refinery fire seen originated from shipping facility" (https://www.reuters.com/article/refinery-operations-jx-fire-idUSTKG00706520 110312). Reuters. Archived (https://web.archive.org/web/20110315222529/http://www.reuters.com/article/2011/03/12/refinery-operations-jx-fire-idUSTKG00706520110312) from the original on 15 March 2011. Retrieved 14 March 2011.
- 314. Analysis Oil markets adjust to Japan's disaster (http://www.argusmedia.com/pages/NewsBody.aspx?menu=yes&id=744156&print=yes). Argus Media, 16 March 2011. Retrieved 18 March 2011. Archived (https://web.archive.org/web/20110407005135/http://www.argusmedia.com/pages/NewsBody.aspx?menu=yes&id=744156&print=yes) 7 April 2011 at the Wayback Machine
- Japan quake begins to impact LNG trade (http://www.argusmedia.com/pages/NewsBody.aspx? menu=yes&id=744031&print=yes)*Argus Media*, 15 March 2011. Retrieved 18 March 2011. Archived (https://web.archive.org/web/20110407005139/http://www.argusmedia.com/pages/NewsBody.aspx?menu=yes&id=744031&print=yes) 7 April 2011 at the Wayback Machine
- 316. Tsunami Disaster: "Japan's Sendai says LNG Infrastructure Badly Damaged" (http://www.argus

- Retrieved 18 March 2011. Archived (https://web.archive.org/web/20110407005142/http://www.argusmedia.com/pages/NewsBody.aspx?id=744173&menu=yes) 7 April 2011 at the Wayback Machine
- 317. Kanekiyo, Kensuke; Ishimura, Akira, eds. (March 2011). "Eastern Japan paralyzed by unprecedented earthquake" (http://eneken.ieej.or.jp/en/jeb/1103.pdf) (PDF). Japan Energy Brief (12).
- 318. "Japan earthquake: Evacuations ordered as fears grow of radiation leak at nuclear plant; News.com.au" (http://www.news.com.au/world/japan-earthquake-evacuations-ordered-as-fears-grow-of-radiation-leak-at-nuclear-plant/story-e6frfkyi-1226020473244). Agence France-Presse. 12 March 2011. Archived (https://web.archive.org/web/20110407005115/http://www.news.com.au/world/japan-earthquake-evacuations-ordered-as-fears-grow-of-radiation-leak-at-nuclear-plant/story-e6frfkyi-1226020473244) from the original on 7 April 2011. Retrieved 13 March 2011.
- 319. "Japan initiates emergency protocol after earthquake" (https://web.archive.org/web/201103240 03237/http://www.neimagazine.com/story.asp?sectioncode=132&storyCode=2059127).

  Nuclear Engineering International. 11 March 2011. Archived from the original (http://www.neimagazine.com/story.asp?sectioncode=132&storyCode=2059127) on 24 March 2011. Retrieved 11 March 2011.
- 320. Lipscy, Phillip Y; Kushida, Kenji E; Incerti, Trevor (2013). "The Fukushima Disaster and Japan's Nuclear Plant Vulnerability in Comparative Perspective". *Environmental Science & Technology*. 47 (12): 6082–6088. Bibcode:2013EnST...47.6082L (https://ui.adsabs.harvard.edu/abs/2013EnST...47.6082L). doi:10.1021/es4004813 (https://doi.org/10.1021%2Fes4004813). PMID 23679069 (https://pubmed.ncbi.nlm.nih.gov/23679069). S2CID 12474791 (https://api.semanticscholar.org/CorpusID:12474791).
- 321. Sample, Ian (13 March 2011). "Japan's nuclear fears intensify at two Fukushima power stations" (https://www.theguardian.com/world/2011/mar/13/japan-nuclear-plants-fukushima-eart hquake). *The Guardian*. London. Archived (https://web.archive.org/web/20110315004453/http://www.guardian.co.uk/world/2011/mar/13/japan-nuclear-plants-fukushima-earthquake) from the original on 15 March 2011. Retrieved 13 March 2011.
- Japan Earthquake: More Nuclear Plants Lose Power (http://uk.ibtimes.com/articles/132203/201 10408/nuclear-plants-in-onagawa-higashidori-lose-power.htm), *International Business Times*, Jesse Emspak, 8 April 2011 Archived (https://web.archive.org/web/20110410030716/http://uk.ibtimes.com/articles/132203/20110408/nuclear-plants-in-onagawa-higashidori-lose-power.htm) 10 April 2011 at the Wayback Machine
- 323. Yamaguchi, Mari (11 August 2012). "Nuke plant near quake epicenter undamaged" (https://web.archive.org/web/20130413092319/http://bigstory.ap.org/article/iaea-nuke-plant-near-fukushima-largely-undamaged). Associated Press. p. 8. Archived from the original (http://bigstory.ap.org/article/iaea-nuke-plant-near-fukushima-largely-undamaged) on 13 April 2013. Retrieved 26 February 2013.
- 324. "Nuclear Power in Japan: Japanese Nuclear Energy" (http://world-nuclear.org/information-librar y/country-profiles/countries-g-n/japan-nuclear-power.aspx). World Nuclear Association.

  Retrieved 5 March 2019.
- 325. McCurry, Justin (11 March 2011). "Japan Declares 'Nuclear Emergency' after Quake" (https://www.theguardian.com/world/2011/mar/11/japan-declares-nuclear-emergency-quake). *The Guardian*. London. Archived (https://web.archive.org/web/20110314183941/http://www.guardia

- n.co.uk/world/2011/mar/11/japan-declares-nuclear-emergency-quake) from the original on 14 March 2011. Retrieved 11 March 2011.
- 326. Sato, Shigemi (12 March 2011). "High radiation in Japanese nuclear plant" (https://web.archive.org/web/20120314063620/http://www.anhourago.com.au/show.aspx?l=8083104). Sydney Morning Herald (AFP). anhourago.com.au. Agence France-Presse. Archived from the original (http://www.anhourago.com.au/show.aspx?l=8083104) on 14 March 2012. Retrieved 13 March 2012.
- 327. "Japan Tsunami" (https://www.bbc.co.uk/news/world-middle-east-12307698). BBC News.

  Archived (https://web.archive.org/web/20110129054756/http://www.bbc.co.uk/news/world-middle-east-12307698) from the original on 29 January 2011. Retrieved 11 March 2011.
- 328. "Radioactive Material May Have Leaked from Japanese Reactor" (http://edition.cnn.com/2011/WORLD/asiapcf/03/11/japan.nuclear/index.html). *CNN International*. 11 March 2011. Archived (https://web.archive.org/web/20110407005058/http://edition.cnn.com/2011/WORLD/asiapcf/03/11/japan.nuclear/index.html) from the original on 7 April 2011. Retrieved 11 March 2011.
- 329. <u>Hiroko Tabuchi</u>, Matthew L. Wald. Partial Meltdowns Presumed at Crippled Reactors (https://www.nytimes.com/2011/03/14/world/asia/14nuclear.html). *The New York Times*, 13 March 2011
- 330. Chico Harlan (12 March 2011). "Japan quake: With two natural disasters and a nuclear emergency, recovery begins]" (https://www.washingtonpost.com/wp-dyn/content/article/2011/0 3/12/AR2011031201452.html?hpid%3Dtopnews). *The Washington Post.*
- 331. "Analysis: A month on, Japan nuclear crisis still scarring," (http://in.ibtimes.com/articles/132391/20110409/japan-nuclear-crisis-radiation.htm) Archived (https://web.archive.org/web/201104140 05117/http://in.ibtimes.com/articles/132391/20110409/japan-nuclear-crisis-radiation.htm) 14 April 2011 at the Wayback Machine International Business Times (Australia). 9 April 2011. Retrieved 12 April 2011; excerpt, According to James Acton, Associate of the Nuclear Policy Program at the Carnegie Endowment for International Peace, "Fukushima is not the worst nuclear accident ever but it is the most complicated and the most dramatic ... This was a crisis that played out in real time on TV. Chernobyl did not."
- 332. "asahi.com(朝日新聞社): 福島市内の水道水から放射性物質検出 国の基準は下回る 東日本大震災" (http://www.asahi.com/special/10005/TKY201103160286.html). *Asahi Shimbun*. Japan. 3 January 2011. Archived (https://web.archive.org/web/20110407005053/http://www.asahi.com/special/10005/TKY201103160286.html) from the original on 7 April 2011. Retrieved 17 March 2011.
- 333. "1都5県の水道水から放射性物質、国基準下回る: 科学" (http://www.yomiuri.co.jp/science/news/20110319-OYT1T00743.htm). *Yomiuri Shimbun*. Japan. 19 March 2011. Archived (https://web.archive.org/web/20110407005105/http://www.yomiuri.co.jp/science/news/20110319-OYT1T00743.htm) from the original on 7 April 2011. Retrieved 19 March 2011.
- 334. "水道水 制限値を全国で下回る" (https://k.nhk.jp/knews/20110319/k10014787301000.html). NHK News. Archived (https://archive.today/20240522080537/https://www.webcitation.org/5xVbO9cRA?url=http://webcache.googleusercontent.com.nyud.net/search%3Fq=cache:l6wPxN4qqsEJ:k.nhk.jp/knews/20110319/k10014787301000.html) from the original on 22 May 2024. Retrieved 19 March 2011.
- 335. "asahi.com(朝日新聞社): 福島の土壌から微量ストロンチウム 水溶性の放射性物質 社会" (htt ps://web.archive.org/web/20110413211919/http://www.asahi.com/national/update/0412/TKY20 1104120522.html). Archived from the original (http://www.asahi.com/national/update/0412/TKY 201104120522.html) on 13 April 2011.

- 336. "asahi.com(朝日新聞社): 原発から40キロの土壌、高濃度セシウム 半減期30年 東日本大震災" (http://www.asahi.com/special/10005/TKY201103230215.html). *Asahi Shimbun*. Japan. 1 March 2011. Archived (https://web.archive.org/web/20110407005055/http://www.asahi.com/special/10005/TKY201103230215.html) from the original on 7 April 2011. Retrieved 26 March 2011.
- 337. "asahi.com(朝日新聞社): 東京・神奈川含む汚染マップ公表 一部で1万ベクレル超 東日本大震 災" (http://www.asahi.com/special/10005/TKY201110060625.html). *Asahi Shimbun*. 6 October 2011. Retrieved 13 April 2012.
- 338. Jae Hur (27 March 2011). "Food Contamination Set to Rise as Japan Fights Radiation Crisis at Reactor" (https://www.bloomberg.com/news/2011-03-27/food-contamination-set-to-rise-as-japa n-fights-radiation-crisis-at-reactor.html). Bloomberg. Archived (https://web.archive.org/web/201 10407005059/http://www.bloomberg.com/news/2011-03-27/food-contamination-set-to-rise-as-japan-fights-radiation-crisis-at-reactor.html) from the original on 7 April 2011.
- 339. "Fukushima: Japan approves releasing wastewater into ocean" (https://www.bbc.com/news/wor ld-asia-56728068). *BBC*. 13 April 2021.
- 340. Mogi, Chikako (11 March 2011). "Fire at Tōhoku Elec Onagawa nuclear plant -Kyodo" (https://www.reuters.com/article/quake-japan-nuclear-idUSLHE7E801E20110311). Reuters. Archived (https://web.archive.org/web/20110407005116/http://www.reuters.com/article/2011/03/11/quake-japan-nuclear-idUSLHE7E801E20110311) from the original on 7 April 2011. Retrieved 13 March 2011.
- 341. "Fire at nuclear power plant extinguished" (http://www.theaustralian.com.au/fire-at-nuclear-power-plant-others-shut-down/story-fn84naht-1226020092352). *The Australian*. 12 March 2011. Archived (https://web.archive.org/web/20110407005122/http://www.theaustralian.com.au/fire-at-nuclear-power-plant-others-shut-down/story-fn84naht-1226020092352) from the original on 7 April 2011. Retrieved 13 March 2011.
- 342. Hafez Ahmed. "March 2011 Japan's atomic plant neighbours mull leaving homes" (http://www.t hefinancialexpress-bd.com/more.php?news\_id=130958&date=31). Thefinancialexpress-bd.com. Archived (https://web.archive.org/web/20110728014832/http://www.thefinancialexpress-bd.com/more.php?news\_id=130958&date=31) from the original on 28 July 2011. Retrieved 7 September 2011.
- 343. "IAEA update on Japan Earthquake" (http://www.iaea.org/newscenter/news/tsunamiupdate01.h tml). iaea.org. 2011. Archived (https://web.archive.org/web/20110314165946/http://www.iaea.org/newscenter/news/tsunamiupdate01.html) from the original on 14 March 2011. Retrieved 13 March 2011.
- 344. "IAEA update on Japan Earthquake" (http://www.iaea.org/newscenter/news/2011/fukushima130 311.html). iaea.org. 13 March 2011. Archived (https://web.archive.org/web/20110331005052/http://www.iaea.org/newscenter/news/2011/fukushima130311.html) from the original on 31 March 2011. Retrieved 13 March 2011.
- 345. Chico Harlan, Steven Mufson: Japanese nuclear plants' operator scrambles to avert meltdowns (https://www.washingtonpost.com/wp-dyn/content/article/2011/03/12/AR2011031205493.html? hpid=topnews). *The Washington Post*, 11 March 2011 Archived (https://web.archive.org/web/20110428005811/http://www.washingtonpost.com/wp-dyn/content/article/2011/03/12/AR2011031205493.html?hpid=topnews) 28 April 2011 at the Wayback Machine
- 346. "Sea water injected into troubled Fukushima power plant" (http://www.mb.com.ph/articles/3091 72/sea-water-injected-troubled-fukushima-power-plant). *Manila Bulletin*. 2011. Archived (https://www.mb.archive.org/wab/20110407005138/http://www.mb.com.ph/articles/300172/sea-water-inject

- ed-troubled-fukushima-power-plant) from the original on 7 April 2011. Retrieved 13 March 2011.
- 347. "Cooling system pump stops at Tokai No. 2 plant-Kyodo; Energy & Oil; Reuters" (https://web.ar chive.org/web/20110407005117/http://af.reuters.com/article/energyOilNews/idAFTKG00708120 110313). Reuters. 13 March 2011. Archived from the original (https://af.reuters.com/article/energyOilNews/idAFTKG00708120110313) on 7 April 2011. Retrieved 13 March 2011.
- 348. Takenaka, Kiyoshi (13 March 2011). "Tokai No. 2 nuke plant cooling process working operator" (http://uk.reuters.com/article/uk-japan-quake-tokai-idUKTRE72C2RL20110313). Reuters. Archived (https://web.archive.org/web/20110407005118/http://uk.reuters.com/article/2011/03/13/uk-japan-quake-tokai-idUKTRE72C2RL20110313) from the original on 7 April 2011. Retrieved 13 March 2011.
- 349. NHK World, "Tōhoku Expressway Reopened To All Traffic", 24 March 2011.
- 350. Chu, Kathleen; Sakamaki, Sachiko (24 March 2011). "Highway to Japan Quake Area Opens as Casualties Pass 25,000" (https://web.archive.org/web/20110324215533/http://www.businessweek.com/news/2011-03-24/highway-to-japan-quake-area-opens-as-casualties-pass-25-000.htm

  | Discription | Discriptio
- 351. NHK News, 23:30 JST
- 352. "Many Rail Services in Tokyo Suspended After Quake" (http://e.nikkei.com/e/fr/tnks/Nni201103 11D11JF318.htm). NIKKEI. 12 March 2011. Archived (https://web.archive.org/web/2011031600 2516/http://e.nikkei.com/e/fr/tnks/Nni20110311D11JF318.htm) from the original on 16 March 2011. Retrieved 12 March 2011.
- 353. Associated Press, "When Tokyo's clockwork trains stopped ticking", *The Japan Times*, 13 March 2011, p. 3.
- 354. Kyodo News, "Disney reality check for the stuck", *The Japan Times*, 13 March 2011, p. 3.
- 355. "Yokota provides support following massive earthquake" (https://web.archive.org/web/2011040 7005141/http://www.yokota.af.mil/news/story.asp?id=123246410). Archived from the original (http://www.yokota.af.mil/news/story.asp?id=123246410) on 7 April 2011. Retrieved 11 March 2011.
- 356. Kyodo News, "USS Reagan on way", The Japan Times, 13 March 2011, p. 2.
- 357. "JR東日本: 列車運行情報" (http://traininfo.jreast.co.jp/train\_info/service.aspx).
  Traininfo.jreast.co.jp. Archived (https://web.archive.org/web/20110324104035/http://traininfo.jreast.co.jp/train\_info/service.aspx) from the original on 24 March 2011. Retrieved 11 March 2011.
- 358. "脱線のJR仙石線車内から、県警ヘリで9人救出:社会:YOMIURI ONLINE(読売新聞)" (http://www.yomiuri.co.jp/national/news/20110312-OYT1T00215.htm?from=main2). *Yomiuri Shimbun*. Japan. Archived (https://web.archive.org/web/20110407005109/http://www.yomiuri.co.jp/national/news/20110312-OYT1T00215.htm?from=main2) from the original on 7 April 2011. Retrieved 12 March 2011.
- 359. Hironari Akiyama; Takeharu Ishibashi (13 March 2011). "Kesennuma described as 'hellish sight'" (http://www.yomiuri.co.jp/dy/national/T110312004840.htm). *Yomiuri Shimbun*. Japan. Archived (https://web.archive.org/web/20110316043821/http://www.yomiuri.co.jp/dy/national/T1 10312004840.htm) from the original on 16 March 2011. Retrieved 16 March 2011.
- 360. "23駅流失、線路被害680か所...JR東日本: 社会: YOMIURI ONLINE(読売新聞)" (https://web.ar

- chive.org/web/20110403044158/http://www.yomiuri.co.jp/national/news/20110331-OYT1T00855.htm). Archived from the original (http://www.yomiuri.co.jp/national/news/20110331-OYT1T00855.htm) on 3 April 2011.
- 361. "Full Tōhoku Shinkansen Line services to be restored by late April" (http://www.asahi.com/english/TKY201103290189.html). The Asahi Shimbun Company. 30 March 2001. Archived (https://web.archive.org/web/20110405075057/http://www.asahi.com/english/TKY201103290189.html) from the original on 5 April 2011. Retrieved 2 April 2011.
- 362. "How Japan's Rail Network Survived the Earthquake" (http://www.railway-technology.com/features/feature122751). Railway Technology. 27 June 2011. Retrieved 22 August 2013.
- 363. "asahi.com(朝日新聞社): 東北新幹線、東京一那須塩原で再開 各停、1時間に1本" (http://www.asahi.com/national/update/0315/TKY201103150121.html). Asahi Shimbun. Japan. 15 March 2011. Archived (https://web.archive.org/web/20110407005101/http://www.asahi.com/national/update/0315/TKY201103150121.html) from the original on 7 April 2011. Retrieved 15 March 2011.
- 364. "No. of dead or missing tops 22,000; bodies buried in rare measure" (https://archive.today/2011 0418164244/http://www.japantoday.com/category/national/view/no-of-dead-or-missing-tops-21 000-bodies-buried-in-rare-measure). *Japan Today*. 22 March 2001. Archived from the original (http://www.japantoday.com/category/national/view/no-of-dead-or-missing-tops-21000-bodies-buried-in-rare-measure) on 18 April 2011. Retrieved 2 April 2011.
- 365. "Gradual Restoration of Infrastructure Continues at Disaster Areas" (http://e.nikkei.com/e/fr/tnk s/Nni20110318D18JF316.htm). *Nikkei*. 18 March 2001. Archived (https://web.archive.org/web/2 0110407005131/http://e.nikkei.com/e/fr/tnks/Nni20110318D18JF316.htm) from the original on 7 April 2011. Retrieved 2 April 2011.
- 366. "仙台-東京「はやぶさ」8分短縮 半年ぶりダイヤ復旧" (http://www.asahi.com/travel/rail/news/TKY201109230547.html). Asahi Shimbun. Japan. 23 September 2011. Retrieved 24 September 2011.
- 367. "asahi.com(朝日新聞社): 計画停電で影響が出る主な鉄道(午前7時現在) 社会" (http://www.asahi.com/national/update/0314/TKY201103130323.html). *Asahi Shimbun*. Japan. Archived (https://web.archive.org/web/20110407005107/http://www.asahi.com/national/update/0314/TKY201103130323.html) from the original on 7 April 2011. Retrieved 14 March 2011.
- 368. "Tokyo phone lines jammed, trains stop" (https://web.archive.org/web/20110407005131/http://articles.timesofindia.indiatimes.com/2011-03-12/rest-of-world/28683249\_1\_trains-phone-lines-tokyo). The Times of India. India. 12 March 2011. Archived from the original (http://articles.timesofindia.indiatimes.com/2011-03-12/rest-of-world/28683249\_1\_trains-phone-lines-tokyo) on 7 April 2011. "The temblor shook buildings in the capital, left millions of homes across Japan without electricity, shut down the mobile phone network and severely disrupted landline phone service."
- 369. "A Look at the Japanese City Closest to the Quake" (https://www.npr.org/2011/03/11/13446727 7/A-Look-At-The-Japanese-City-Closest-To-The-Quake). NPR.org. Archived (https://web.archive.org/web/20110407005052/http://www.npr.org/2011/03/11/134467277/A-Look-At-The-Japanese-City-Closest-To-The-Quake) from the original on 7 April 2011. Retrieved 26 March 2011.
- 370. "In Japan, Many Undersea Cables Are Damaged: Broadband News and Analysis" (http://gigaom.com/broadband/in-japan-many-under-sea-cables-are-damaged/). Gigaom.com. 14 March 2011. Archived (https://web.archive.org/web/20110315060910/http://gigaom.com/broadband/in-japan-many-under-sea-cables-are-damaged/) from the original on 15 March 2011. Retrieved

I/ WIAICH ZUII.

- 371. Cowie, James (11 March 2011). "Japan Quake Renesys Blog" (http://www.renesys.com/blog/2011/03/japan-quake.shtml). Renesys.com. Archived (https://web.archive.org/web/2011031413 4526/http://www.renesys.com/blog/2011/03/japan-quake.shtml) from the original on 14 March 2011. Retrieved 15 March 2011.
- 372. "Japan's phone networks remain severely disrupted" (http://www.computerworld.com/s/article/9 214261/Japan\_s\_phone\_networks\_remain\_severely\_disrupted). Computerworld. 12 March 2011. Archived (https://web.archive.org/web/20110407005145/http://www.computerworld.com/s/article/9214261/Japan\_s\_phone\_networks\_remain\_severely\_disrupted) from the original on 7 April 2011.
- 373. "AT&T, Sprint & Verizon Offer Free Calls & Texts to Japan from U.S. [Updated]" (http://mashable.com/2011/03/14/att-free-calls-japan/). Mashable. 14 March 2011. Archived (https://web.archive.org/web/20110407005135/http://mashable.com/2011/03/14/att-free-calls-japan/) from the original on 7 April 2011. Retrieved 30 March 2011.
- 374. "T-Mobile USA Waives Call Charges to Japan and Wi-Fi Calling and Text Messaging Charges to and From Japan" (https://web.archive.org/web/20110602012256/http://newsroom.t-mobile.com/articles/t-mobile-assists-customers-Japan). Archived from the original (http://newsroom.t-mobile.com/articles/t-mobile-assists-customers-Japan) on 2 June 2011. Retrieved 29 May 2011.
- 375. "netTALK Extends Free Calling to Japan Through April" (https://web.archive.org/web/20110407 005135/http://www.vancouversun.com/business/netTALK+Extends+Free+Calling+Japan+Through+April/4478989/story.html). 24 November 2001. Archived from the original (https://vancouversun.com/business/netTALK+Extends+Free+Calling+Japan+Through+April/4478989/story.html) on 7 April 2011. Retrieved 30 March 2011.
- 376. "Vonage offers free calls to Japan" (https://web.archive.org/web/20110407005146/http://www.fiercevoip.com/story/vonage-offers-free-calls-japan/2011-03-14). Archived from the original (http://www.fiercevoip.com/story/vonage-offers-free-calls-japan/2011-03-14/) on 7 April 2011. Retrieved 30 March 2011.
- 377. "Deutsche Telekom: Konzern erleichtert Kommunikation nach Japan" (https://web.archive.org/web/20120314063706/http://www.telekom.com/medien/konzern/29364). Deutsche Telekom. 17 March 2011. Archived from the original (http://www.telekom.com/medien/konzern/29364) on 14 March 2012. Retrieved 13 March 2012.
- 378. "Mitsubishi Heavy Industries bids goodbye to F2 aircraft" (https://web.archive.org/web/2011093 0235506/http://mdn.mainichi.jp/mdnnews/business/news/20110928p2a00m0na017000c.html). Archived from the original (http://mdn.mainichi.jp/mdnnews/business/news/20110928p2a00m0 na017000c.html) on 30 September 2011. Retrieved 28 September 2011.
- 379. "Earthquake devastates Japan F-2 sqd" (http://www.flightglobal.com/blogs/the-dewline/2011/0 3/earthquake-devastates-japan-f-.html). Retrieved 28 September 2011.
- 380. "Tsunami and earthquake in Japan: latest pictures of the damage" (https://www.telegraph.co.uk/news/picturegalleries/worldnews/8380342/Tsunami-and-earthquake-in-Japan-latest-pictures-of-the-damage.html). *The Daily Telegraph*. London. 14 March 2011. Archived (https://ghostarchive.org/archive/20220111/https://www.telegraph.co.uk/news/picturegalleries/worldnews/8380342/Tsunami-and-earthquake-in-Japan-latest-pictures-of-the-damage.html) from the original on 11 January 2022. Retrieved 28 September 2011.
- 381. "Air SDF to scrap 12 fighters, citing tsunami damage" (https://web.archive.org/web/2011102619 2518/http://ajw.asahi.com/article/behind\_news/social\_affairs/AJ2011091510588). Archived from the original (http://ajw.asahi.com/article/behind\_news/social\_affairs/AJ2011091510588) on

- 26 October 2011. Retrieved 28 September 2011.
- 382. "Damages to Cultural Properties in 'the Great East Japan Earthquake' " (https://web.archive.org/web/20120328065531/http://www.bunka.go.jp/english/pdf/2011\_Tohoku\_ver14.pdf) (PDF). Agency for Cultural Affairs. 16 February 2012. Archived from the original (http://www.bunka.go.jp/english/pdf/2011\_Tohoku\_ver14.pdf) (PDF) on 28 March 2012. Retrieved 22 April 2012.
- 東日本大震災による文化芸術分野の被災状況 (https://web.archive.org/web/20120425065349/http://www.bunka.go.jp/bunkazai/tohokujishin\_kanren/hisaijyokyo.html) [Effects of the 2011 Tōhoku earthquake and tsunami in the field of Culture and the Arts] (in Japanese). Agency for Cultural Affairs. Archived from the original (http://www.bunka.go.jp/bunkazai/tohokujishin\_kanren/hisaijyokyo.html) on 25 April 2012. Retrieved 22 April 2012.
- 384. "岡倉天心ゆかりの文化財「六角堂」、津波で消失" (https://web.archive.org/web/20110315002 104/http://www.yomiuri.co.jp/national/culture/news/20110312-OYT1T00635.htm). *Yomiuri Shimbun*. 12 March 2011. Archived from the original (http://www.yomiuri.co.jp/national/culture/news/20110312-OYT1T00635.htm) on 15 March 2011. Retrieved 6 May 2011.
- 385. "Damage to Cultural Properties" (https://web.archive.org/web/20110512010025/http://www.bunka.go.jp/bunkashingikai/seisaku/09\_01/pdf/shiryo\_6.pdf) (PDF). Agency for Cultural Affairs. 27 April 2011. Archived from the original (http://www.bunka.go.jp/bunkashingikai/seisaku/09\_01/pdf/shiryo\_6.pdf) (PDF) on 12 May 2011. Retrieved 9 May 2011.
- 386. "An Interim Report on the Situation of Cultural Heritage in Japan after the Tōhoku district -off the Pacific Ocean Earthquake (or Tōhoku Earthquake)" (https://web.archive.org/web/20110512 010023/http://www.iccrom.org/eng/news\_en/2011\_en/various\_en/13\_24earthquakeJapan\_en.pdf) (PDF). ICCROM. Archived from the original (http://www.iccrom.org/eng/news\_en/2011\_en/various\_en/13\_24earthquakeJapan\_en.pdf) (PDF) on 12 May 2011. Retrieved 8 May 2011.
- 387. "UNESCO move brings joy" (https://archive.today/20110511123227/http://www.yomiuri.co.jp/dy/national/T110507002957.htm). *Yomiuri Shimbun*. Archived from the original (http://www.yomiuri.co.jp/dy/national/T110507002957.htm) on 11 May 2011. Retrieved 9 May 2011.
- 388. Rajib Shaw; Yukiko Takeuchi (2012). *East Japan Earthquake and Tsunami: Evacuation, Communication, Education and Volunteerism*. Singapore: Research Publishing Services. p. 288. ISBN 978-981-07-0186-4.
- 389. Peter Ford (18 July 2011). "Japan tackles mountains of trash" (http://www.csmonitor.com/Worl d/Asia-Pacific/2011/0715/Japan-tackles-mountains-of-trash-left-in-tsunami-s-wake). *The Christian Science Monitor.* p. 12.
- 390. Mejia, Paula (12 April 2015). "Piece of Ship from Japan's 2011 Tsunami Surfaces in Oregon" (h ttp://www.newsweek.com/piece-ship-japans-2011-tsunami-surfaces-oregon-321793). Newsweek. Retrieved 13 April 2015.
- 391. Mairs, Jessica (8 February 2016). "Stone memorial by Koishikawa Architects marks the 2011 Japan earthquake" (https://www.dezeen.com/2016/02/08/stone-memorial-koishikawa-architects -2011-japan-earthquake/). *Dezeen*. Retrieved 12 October 2021.
- 392. Lovett, Richard A. (14 March 2011). "Japan Earthquake Not the 'Big One'?" (https://web.archive.org/web/20110316002506/http://news.nationalgeographic.com/news/2011/03/110315-japan-earthquake-tsunami-big-one-science/). National Geographic News. Archived from the original (http://news.nationalgeographic.com/news/2011/03/110315-japan-earthquake-tsunami-big-one-science/) on 16 March 2011. Retrieved 17 March 2011.
- 393. Achenbach, Joel (11 March 2011). "Japan: The 'Big One' hit, but not where they thought it would" (https://www.washingtonpost.com/wp-dvp/content/article/2011/03/11/AR2011031102415

- \_pf.html). The Washington Post. Archived (https://web.archive.org/web/20110428005820/http://www.washingtonpost.com/wp-dyn/content/article/2011/03/11/AR2011031102415\_pf.html) from the original on 28 April 2011. Retrieved 17 March 2011.
- 394. Powell, Devin (17 March 2011). "Japan Quake Epicenter Was in Unexpected Location" (https://www.wired.com/wiredscience/2011/03/japan-earthquake-surpise/). Wired News. Archived (https://web.archive.org/web/20110319200346/http://www.wired.com/wiredscience/2011/03/japan-earthquake-surpise/) from the original on 19 March 2011. Retrieved 17 March 2011.
- 395. "三陸沖〜房総沖で「M9」30年以内に30% 地震調査委" (https://web.archive.org/web/20111126 231054/http://sankei.jp.msn.com/affairs/news/111126/dst11112608520000-n1.htm). Sankei Shimbun. 26 November 2011. Archived from the original (https://sankei.jp.msn.com/affairs/news/111126/dst11112608520000-n1.htm) on 26 November 2011. Retrieved 26 November 2011.
- 396. "三陸沖から房総沖にかけての地震活動の長期評価(第二版)について" (http://www.jishin.go.jp/main/chousa/11nov\_sanriku/index.htm). The Headquarters For Earthquake Research Promotion. 25 November 2011. Retrieved 26 November 2011.
- 397. Brown, Eryn (12 March 2011). "Japan earthquake shifted Earth on its axis" (https://latimes.com/news/nationworld/world/la-sci-japan-quake-science-20110313,0,5782113.story). Los Angeles Times. Archived (https://web.archive.org/web/20110316002534/http://www.latimes.com/news/nationworld/world/la-sci-japan-quake-science-20110313,0,5782113.story) from the original on 16 March 2011. Retrieved 13 March 2011.
- 398. Montagner, Jean-Paul; Juhel, Kévin; Barsuglia, Matteo; Ampuero, Jean Paul; Chassande-Mottin, Eric; Harms, Jan; Whiting, Bernard; Bernard, Pascal; Clévédé, Eric; Lognonné, Philippe (2016). "Prompt gravity signal induced by the 2011 Tohoku-Oki earthquake" (https://www.ncbi.nlm.nih.gov/pmc/articles/PMC5121411). Nature Communications. 7: 13349.

  Bibcode:2016NatCo...713349M (https://ui.adsabs.harvard.edu/abs/2016NatCo...713349M).

  doi:10.1038/ncomms13349 (https://doi.org/10.1038%2Fncomms13349). PMC 5121411 (https://www.ncbi.nlm.nih.gov/pmc/articles/PMC5121411). PMID 27874858 (https://pubmed.ncbi.nlm.nih.gov/27874858).
- 399. Todo, Yasuyuki; Nakajima, Kentaro; Matous, Petr (2015). "How do supply chain networks affect the resilience of firms to natural disasters? Evidence from the Great East Japan Earthquake" (https://www.rieti.go.jp/jp/publications/dp/13e028.pdf) (PDF). Regional Science. 55 (2): 209–229. Bibcode:2015JRegS..55..209T (https://ui.adsabs.harvard.edu/abs/2015JRegS..55..209T). doi:10.1111/jors.12119 (https://doi.org/10.1111%2Fjors.12119). S2CID 18261590 (https://api.semanticscholar.org/CorpusID:18261590).
- 100. Matous, Petr; Todo, Yasuyuki (2016). "Energy and resilience: The effects of endogenous interdependencies on trade network formation across space among major Japanese firms" (https://doi.org/10.1017%2Fnws.2015.37). Network Science. 4 (2): 141–163. doi:10.1017/nws.2015.37 (https://doi.org/10.1017%2Fnws.2015.37).
- 101. Smithsonian.com Fault that Caused Japan's 2011 Earthquake is Thin and Slippery (http://www.smithsonianmag.com/science-nature/fault-that-caused-japans-2011-earthquake-is-thin-and-slippery-180948057/?no-ist), 5 December 2013
- 102. Christian Science Monitor Japan's monster quake: Do scientists have key to decode future tremblors? (http://www.csmonitor.com/Science/2013/1206/Japan-s-monster-quake-Do-scientist s-have-key-to-decode-future-temblors), 6 December 2013
- 103. Urabe, J; Suzuki, T; Nishita, T; Makino, W (2013). "Immediate Ecological Impacts of the 2011 Tohoku Earthquake Tsunami on Intertidal Flat Communities" (https://www.ncbi.nlm.nih.gov/pm

c/articles/PMC3641098). *PLOS ONE*. **8** (5): e62779. Bibcode:2013PLoSO...862779U (https://ui.adsabs.harvard.edu/abs/2013PLoSO...862779U). doi:10.1371/journal.pone.0062779 (https://doi.org/10.1371%2Fjournal.pone.0062779). ISSN 1932-6203 (https://www.worldcat.org/issn/1932-6203). PMC 3641098 (https://www.ncbi.nlm.nih.gov/pmc/articles/PMC3641098). PMID 23650529 (https://pubmed.ncbi.nlm.nih.gov/23650529).

## **Further reading**

- Architectural Institute of Japan, ed. (2012). *Preliminary Reconnaissance Report of the 2011 Tōhoku-Chiho Taiheiyo-Oki Earthquake*. Geotechnical, Geological and Earthquake Engineering. Vol. 23. Springer. doi:10.1007/978-4-431-54097-7 (https://doi.org/10.1007%2F978 -4-431-54097-7). ISBN 978-4-431-54096-0.
- Birmingham, Lucy; McNeill, David (2012). Strong in the Rain: Surviving Japan's Earthquake,
   Tsunami and Fukushima Nuclear Disaster. Palgrave Macmillan. p. 256. ISBN 9781137050601.
- [Council for Central] Disaster Management, <u>Cabinet Office</u>, Government of Japan (March 2015). <u>Disaster Management in Japan</u> (http://www.bousai.go.jp/1info/pdf/saigaipamphlet\_je.pd f) (in Japanese and English).
- Parry, Richard Lloyd (2014). Ghosts of the Tsunami: Death and Life in Japan's Disaster Zone.
   Jonathan Cape.
- McLaughlin, Levi (2013). "What Have Religious Groups Done After 3.11? Part 1: A Brief Survey of Religious Mobilization after the Great East Japan Earthquake Disasters" (https://www.academia.edu/4190393). Religion Compass. 7 (8): 294–308. doi:10.1111/rec3.12057 (https://doi.org/10.1111%2Frec3.12057).
- McLaughlin, Levi (2013). "What Have Religious Groups Done After 3.11? Part 2: From Religious Mobilization to 'Spiritual Care'" (https://www.academia.edu/4190405). Religion Compass. 7 (8): 309–325. doi:10.1111/rec3.12056 (https://doi.org/10.1111%2Frec3.12056).

## **Sources**

This article incorporates text from a <u>free content</u> work. Licensed under Cc BY-SA 3.0 IGO (license statement/permission (https://commons.wikimedia.org/wiki/File:United\_Nations\_Environment\_Programme\_Drowning\_in\_Plastics\_%E2%80%93\_Marine\_Litter\_and\_Plastic\_Waste\_Vital\_Graphics.pdf)). Text taken from <u>Drowning in Plastics – Marine Litter and Plastic Waste Vital Graphics</u> (https://www.unep.org/resources/report/drowning-plastics-marine-litter-and-plastic-waste-vital-graphics), United Nations Environment Programme.

## **External links**

- Japan's Killer Quake (https://www.pbs.org/wgbh/nova/video/japans-killer-quake/) NOVA
- The M9.0 Great Tohoku Earthquake (northeast Honshu, Japan) of March 11, 2011 (https://earth

- quake.usgs.gov/archive/product/poster/20110311/us/1481142094043/poster.pdf) from United States Geological Survey (USGS)
- Pacific Tsunami Warning Center (https://web.archive.org/web/20110314083716/http://ptwc.wea ther.gov/) at National Oceanic and Atmospheric Administration (NOAA)
- Map of Tsunami Inundation Areas in Japan (https://reliefweb.int/sites/reliefweb.int/files/resource s/DE687B15F54FBFBD8525785500636B6C-map.pdf) from ReliefWeb (https://www.reliefweb.int/rw/rwb.nsf/db900SID/RKRR-8EZP8P?OpenDocument&rc=3&emid=EQ-2011-000028-JPN)
- Massive earthquake hits Japan (https://www.boston.com/bigpicture/2011/03/massive\_earthquake\_hits\_japan.html) Photos from The Boston Globe
- Japan Earthquake: before and after (http://www.abc.net.au/news/events/japan-quake-2011/bef oreafter.htm) aerial and satellite images from ABC News, credited to Post-earthquake images of Japan (http://google-latlong.blogspot.com/2011/03/post-earthquake-images-of-japan.html)
- Satellite Photos of Japan, Before and After the Quake and Tsunami (https://www.nytimes.com/interactive/2011/03/13/world/asia/satellite-photos-japan-before-and-after-tsunami.html) The New York Times
- Japan in Crisis: A Series of Interviews with Scholars by Peter Shea at the University of Minnesota (https://archive.today/20121211094915/http://ias.umn.edu/phenomena/bat-faculty-interviews/japan-in-crisis-2011/)
- Special: The Tōhoku-Oki Earthquake, Japan (https://www.science.org/action/doSearch?AllField = Tohoku-Oki) free-access scientific papers from Science magazine
- The East Japan Earthquake Archive (Testimonies of survivors, Photographs and Videos on Google Earth) (http://e.nagasaki.mapping.jp/p/japan-earthquake.html)
- PreventionWeb Great East Japan Earthquake 2011 (http://www.preventionweb.net/english/prof essional/news/tags/index.php/pw:jpnearthquake2011/Great%20East%20Japan%20Earthquak e%202011/) Archived (https://web.archive.org/web/20161223123320/http://www.preventionweb.net/english/professional/news/tags/index.php/pw:jpnearthquake2011/Great%20East%20Japan%20Earthquake%202011/) 23 December 2016 at the Wayback Machine
- Video archives 'Remembering 3/11"s channel (https://www.youtube.com/user/FNN311) on YouTube from Fuji News Network
- Interactive Comparisons of Tōhoku Earthquake and Tsunami (https://web.archive.org/web/2017 0214183702/https://beslider.com/album/japan-tohoku-earthquake-and-tsunami) at Beslider.com
- The International Seismological Centre (http://www.isc.ac.uk/) has a bibliography (http://www.isc.ac.uk/cgi-bin/FormatBibprint.pl?evid=16461282) and/or authoritative data (http://www.isc.ac.uk/cgi-bin/web-db-v4?event\_id=16461282&out\_format=IMS1.0&request=COMPREHENSIVE) for this event.
- Map to chronicle all known disasters in Japan from 416 to 2013 (http://dil-db.bosai.go.jp/saigai/) (in Japanese)
- 3/11 The Tsunami (https://www.youtube.com/watch?v=0E2Q7kr4L2c) on YouTube Panic as the sea wall fails; tsunami catches on fire

Retrieved from "https://en.wikipedia.org/w/index.php? title=2011\_Tōhoku\_earthquake\_and\_tsunami&oldid=1238662990"